### Development of a Sensor Web-based Disaster Decision Support System for Integrating Multi-agency Sensor Information

Presenters: Farzad Alamdar and Dr. Mohsen Kalantari Co-researcher: Prof. Abbas Rajabifard Centre for Disaster Management and Public Safety (CDMPS), The University of Melbourne

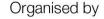
FIG Working Week 2016

CHRISTCHURCH, NEW ZEALAND 2-6 MAY 2016

Recovery

from disaster

**Diamond Partner** 





**Platinum Partners** 





Land Information New Zealand

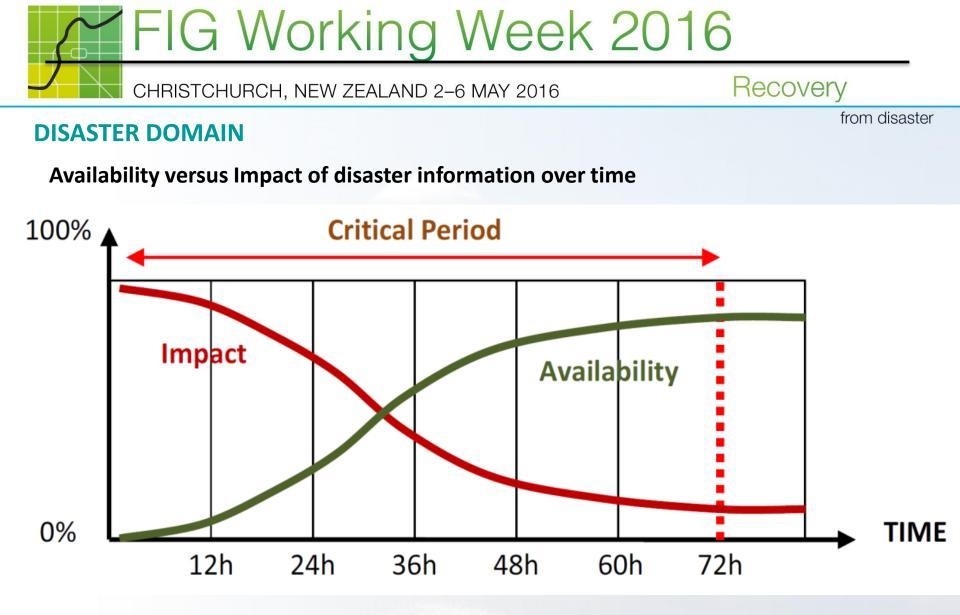
#### **DISASTER DOMAIN**





#### People are panicked and traffic movement is unpredictable.





(Source Murphy 2010:2)



Platinum Partners:

Diamond Partner





Land Information New Zealand



#### SENSING DOMAIN

#### Today, Sensors are everywhere....

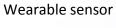




Personnel device

Body cam sensor Automated weather station

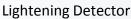
Vital sign sensor





Rain watch radar











Rainfall gauge

**GPS-based tracking** 

sensor

Temperature sensor


Flood detector



**River height gauge** 







Platinum Partners:



CCTV camera in urban areas



CCTV cameras on roads



In ground parking sensor

Source: internet



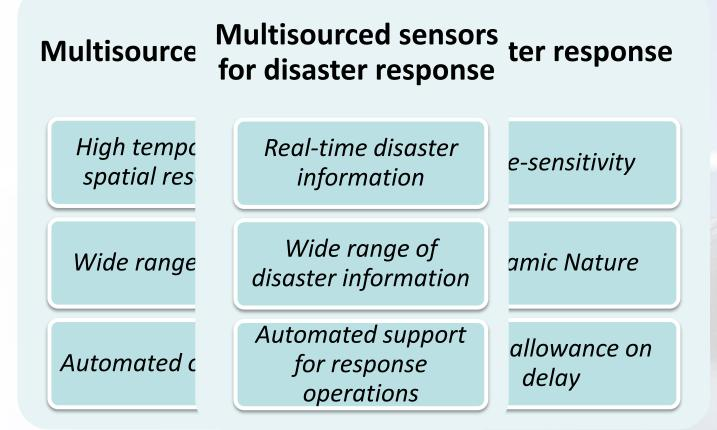




**Diamond Partner** 



from disaster



We need real-time and actionable sensor information reaches government agencies and disaster decision makers



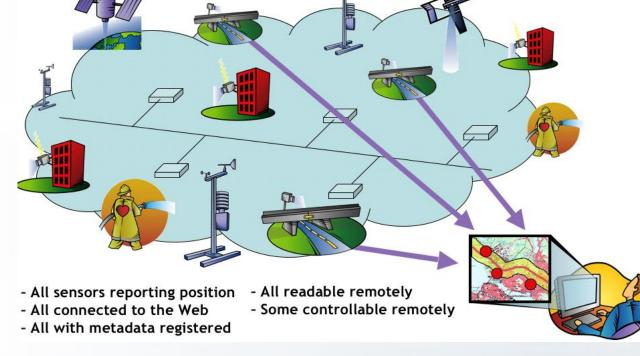
Platinum Partners:







#### **SENSOR WEB**



"... web accessible sensor networks and archived sensor data that can be discovered and accessed using standard protocols and application program interfaces (APIs)"

From OGC 07-0165 - OGC Sensor Web Enablement: Overview and High Level Architecture



Platinum Partners:

**Diamond Partner** 

from disaster





Land Information New Zealand Toitū te whenua



from disaster

#### SHORTCOMINGS

OGC SWE standards:

- not designed for disaster management
- not acknowledged in disaster management sector
- not well studied in multi-agency disaster management

#### Also,

In most cases, providing raw sensor observations is not particularly useful to busy disaster decision-makers.



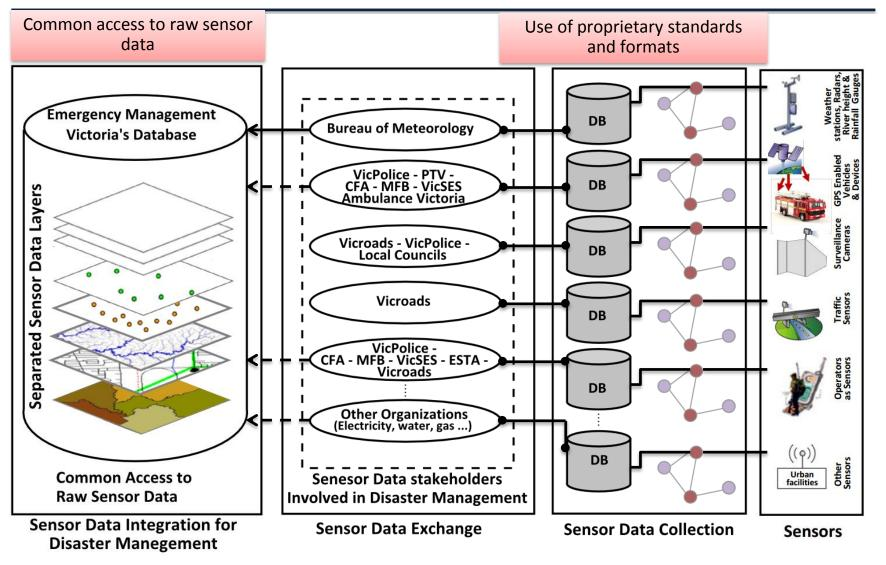
Platinum Partners:

Strimble.



esr

#### CASE STUDY: CURRENT USAGE OF SENSOR DATA IN DISASTER MANAGEMENT SECTOR





Platinum Partners:



🍘 esri



#### AIM

Developing an integrated approach for multi-agency sensor information integration that:

- 1) Ensures <u>interoperability</u> between sensor data providers and disaster management authorities; and
- 2) Supports derivation of <u>actionable</u> emergency information from raw sensor observations.



Platinum Partners:

Trimble.

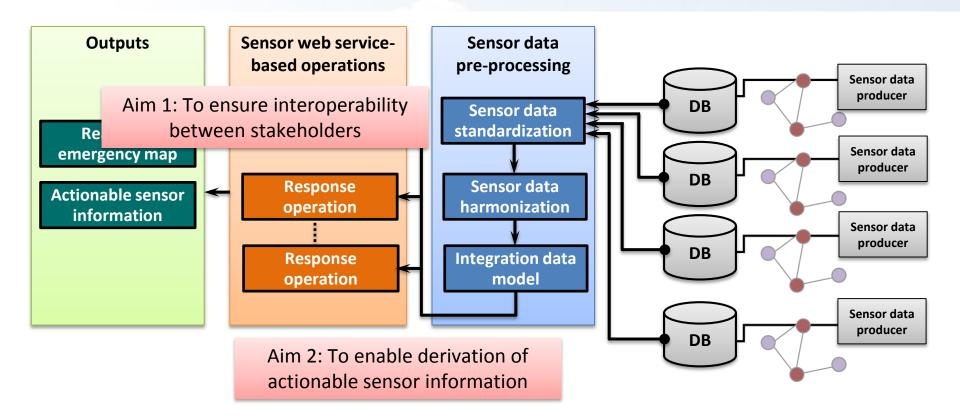


esri

Diamond Partner



#### **CONCEPTUAL DESIGN OF THE PROPOSED APPROACH**





Platinum Partners:

**Trimble** 

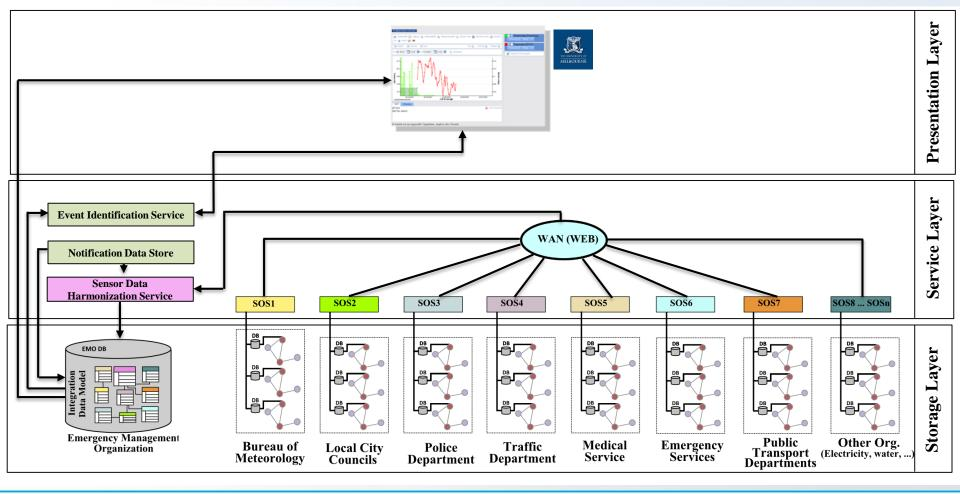


esri

**Diamond Partner** 

## FIG Working Week 2016 CHRISTCHURCH, NEW ZEALAND 2–6 MAY 2016 Recovery

**PROTOTYPE SYSTEM ARCHITECTURE** 





Platinum Partners:

Diamond Partner





## FIG Working Week 2016

CHRISTCHURCH, NEW ZEALAND 2-6 MAY 2016

#### **IMPLEMENTATION TECHNOLOGIES**

from disaster

Recovery

Implementation Technology	License	Purpose
52 <sup>0</sup> North SOS	Open Source	Web-based access to sensor data
CESIUM	Open Source	To visualize sensor observations and the results of services
PostgreSQL + PostGIS	Open Source	to store our sensor data and other spatial datasets.
Ext JS	Open Source	To prepare the user interface of the prototype system.
GeoServer	Open Source	Web-based access to static spatial data
IDDSS	Open Source	To use IDDSS functionalities during prototype development
Apache Tomcat	Open Source	Web server and servlet container
Java	Development Language	developing language for the server side of the prototype system
JavaScript	Development Language	developing language for the client side of the prototype system




Platinum Partners:







#### **IMPLEMENTATION RESULTS**





Platinum Partners:

**Diamond Partner** 

from disaster





Land Information New Zealand Toitū te whenua



#### CONCLUSIONS

- Predominant use of proprietary formats and standards
- Sensor data sources are primarily produced for <u>different</u> <u>purposes</u> rather than disaster management
- In most cases, providing <u>raw sensor observations</u> is not particularly useful to busy disaster decision-makers.
- Improved <u>access, exchange and usage</u> of organizational sensor data for disaster management.
- Existence of <u>other integration levels/issues</u> for sensor data enablement of disaster management.



Platinum Partners:

Diamond Partner





esri

Land Information New Zealand Toitū te whenua



from disaster

# Thank you!





CENTRE FOR Disaster Management And Public Safety

New Zealand



Platinum Partners:



