



Outline

- Kadaster
- 12 trends in land administration
- People Profit Planet and SDI
- Land administration and sustainable development
- Examples of new services
- Conclusion

kadaster



Kadaster International

- Advisory services, sharing knowledge
- Promote value of Land Administration
- Consultancy and international cooperation
- In partnership with World Bank, UN, EU, NLgov, ...
- Integration of geographical structures (Eulis / Inspire)

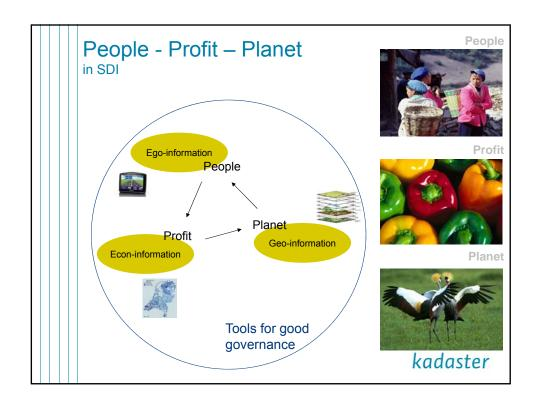


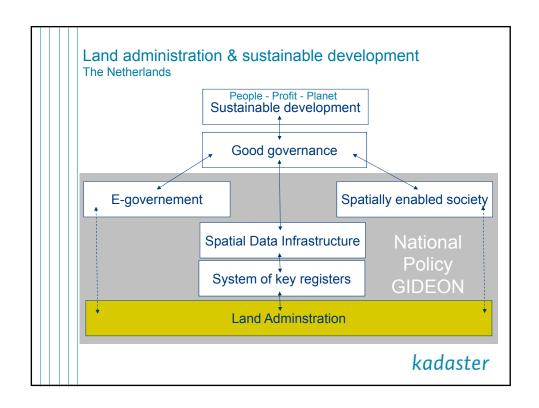
12 trends

Technology push / demand pull

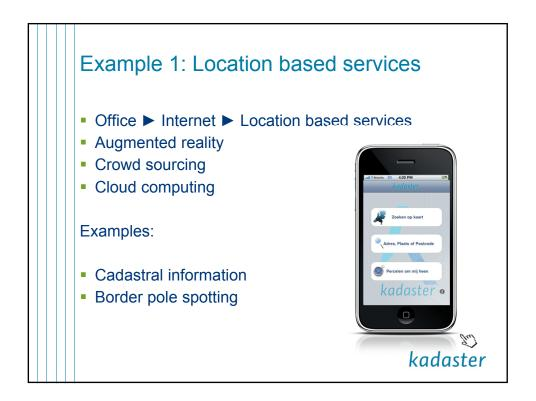
- Mature information infrastructure
- Dynamic process models
- 3D/4D space and time administration
- Parcel design applications
- More than traditional rights, restrictions and responsibilities
- Faster and more direct updating by actors
- International seamless registration
- Formalised semantic web-based content
- Mobile applications
- Monitoring applications
- Community driven cadastral mapping
- OpenCadastreMap

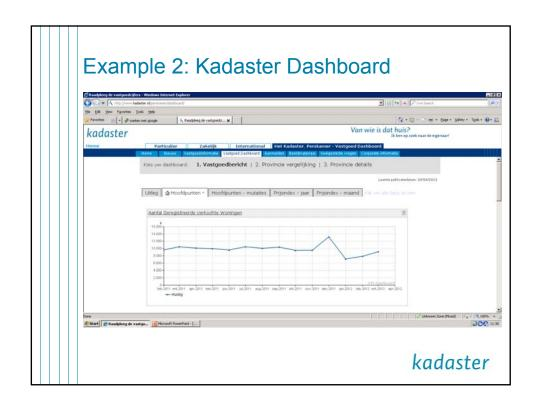
kadaster

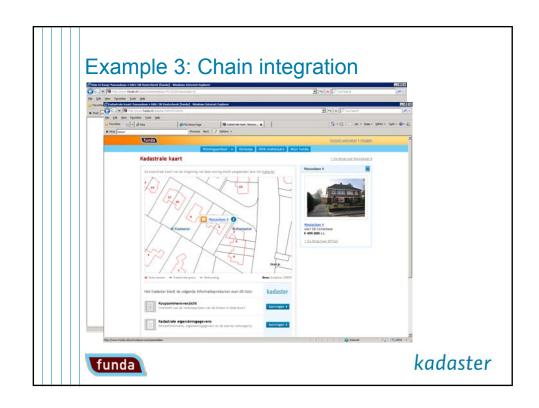




Examples of new services Kadaster – The Netherlands - Location based services - Kadaster dash-board - Chain integration - Kadaster funda







Conclusion

- Trends in LA: Push & Pull
- New products and services in LA
- Think in contributing to sustainable development
- "People Profit Planet" in balance
- Information infrastructure in balance with P-P-P



