

Outline

- 1. Why scenarios in Kadaster NL?
- 2. Four scenarios
- 3. Conclusion
- 4. Spatially Enabled Society

kadaster

1. Why scenarios in Kadaster NL?



- Strategy review
- There is no one future
- Environment Scenario
- Goal Scenario

kadaster

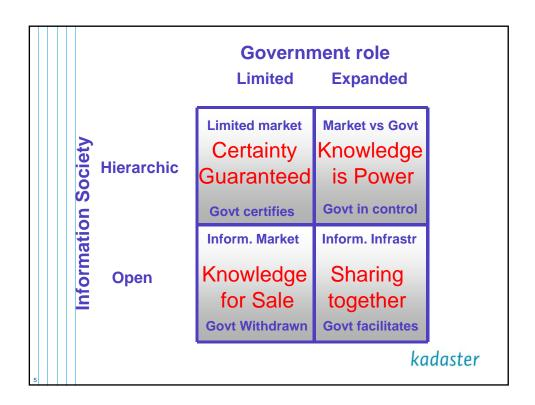
2. Four scenarios

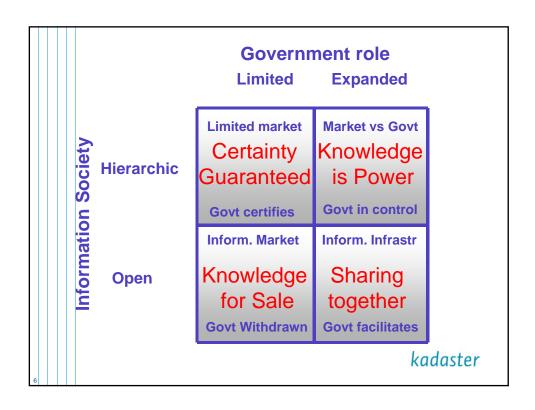
- Fundamental developments
 - Role of the government
 - Limited
 - Expanded
 - Information society
 - Open
 - Hierarchic

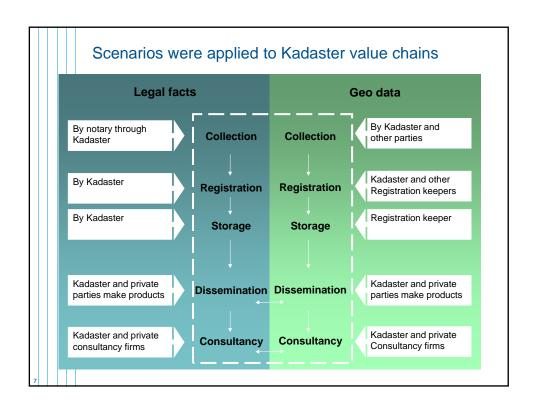




kadaster







3. Conclusion on the process

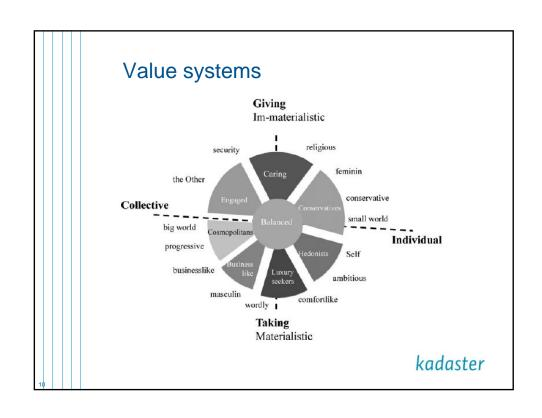
- One group for all scenarios
- · Different methods possible
- Maintenance necessary

kadaster

4. Spatially Enabled Society

- Can scenarios be useful?
 - Societies differ
 - 'Best system' discussions
 - Trend watching
- Is there one kind of SES?
 - 'Sustainable Development'
- Value systems





Examples

- Triple A and Crowdsourcing
 - Europe vs. Africa
- Implementing role of government
 - US vs. China
- Cadastres: towards 3D ánd 0D

kadaster

5. Conclusion

- Definition SES depends on its context
- More flexible definition necessary

kadaster

