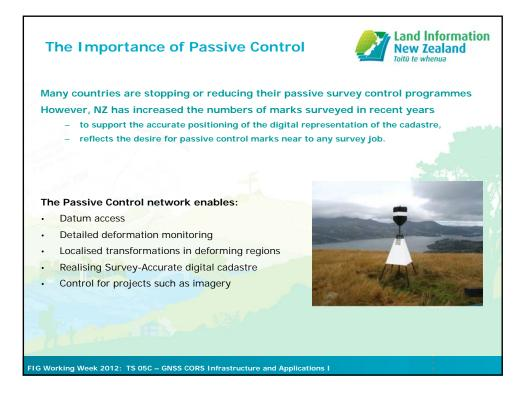
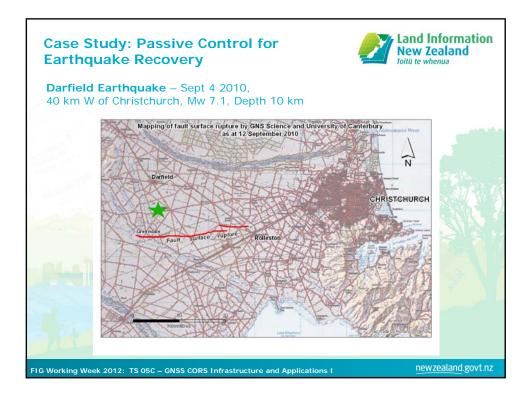


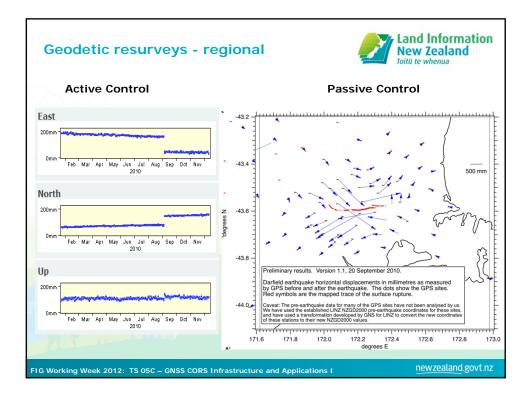


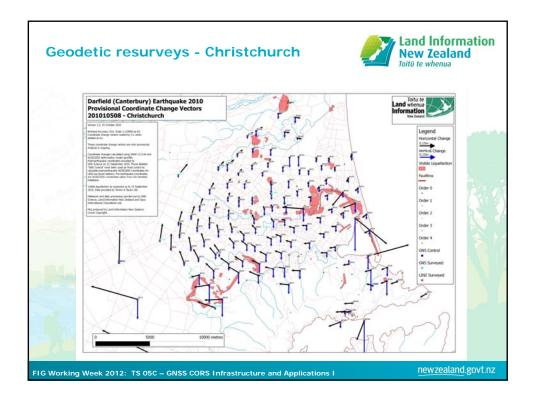
4

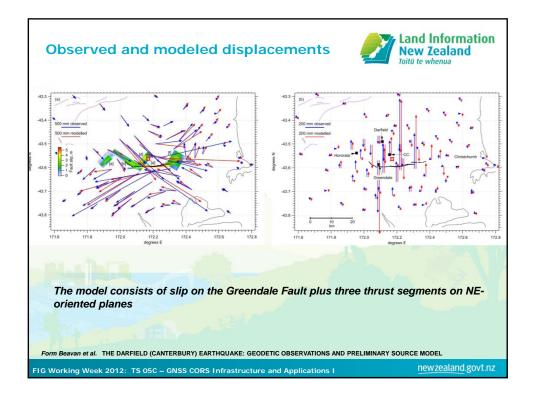






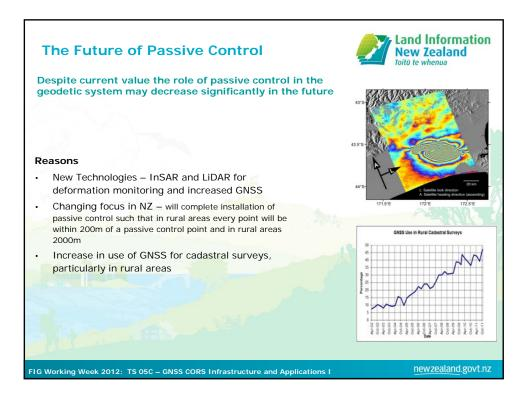






Maximum Range	Geodetic marks	Cadastral control	Total marks
(km)	(order 5 or better)	(order 6 or better)	
0-20	223	4816	56835
20-40	1269	49538	565892
40-60	3176	28632	387606
60-80	673	3681	143593
80-100	487	2182	103995
Total	5828	88849	1257921

the state of the factor



8

