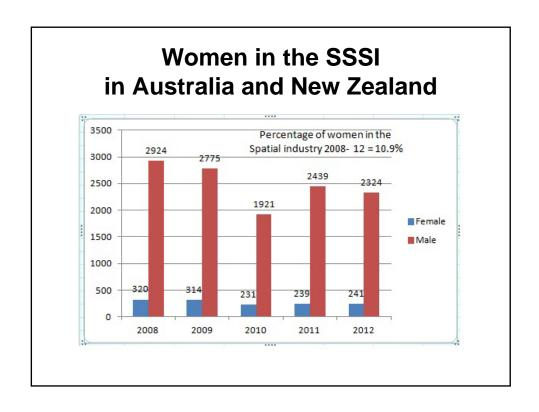
#### Robyn McCUTCHEON, Australia

Where are all the Women in Spatial? (and this includes Surveying)

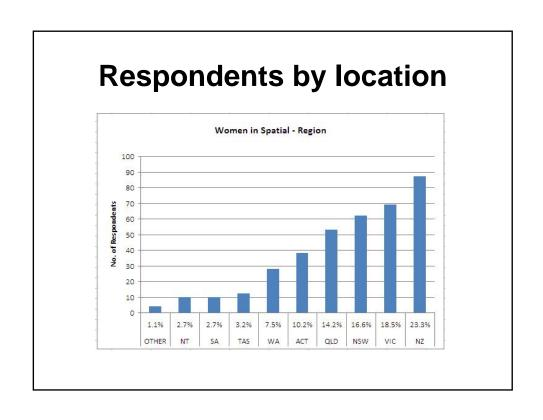
#### **Keywords**

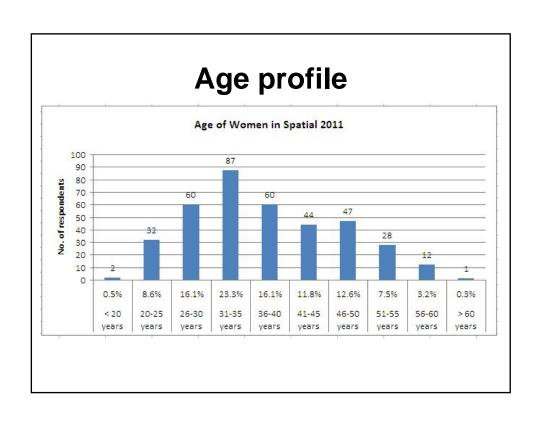


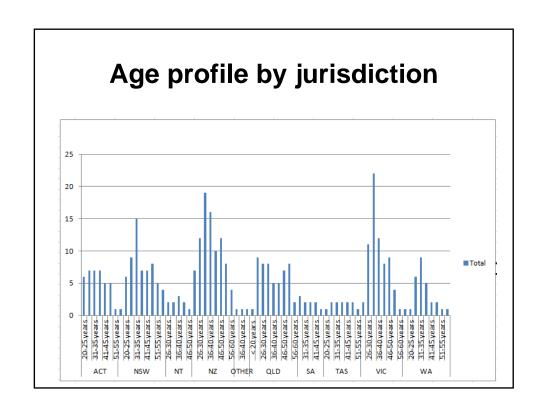


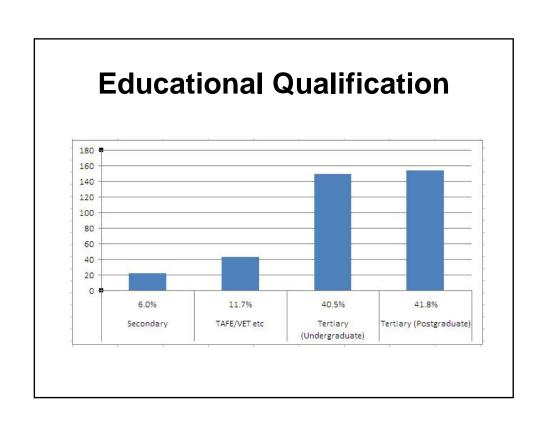
### WIS Survey.

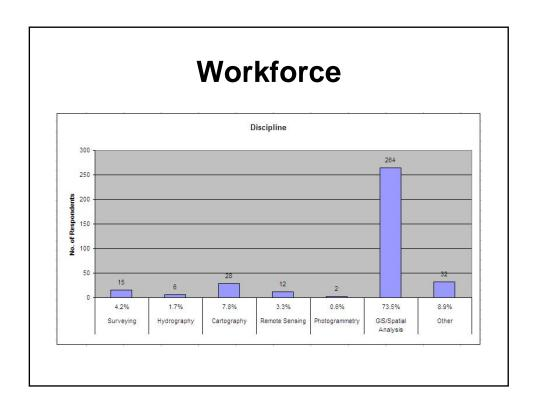
This presentation compares Surveys conducted in 2006 and 2011



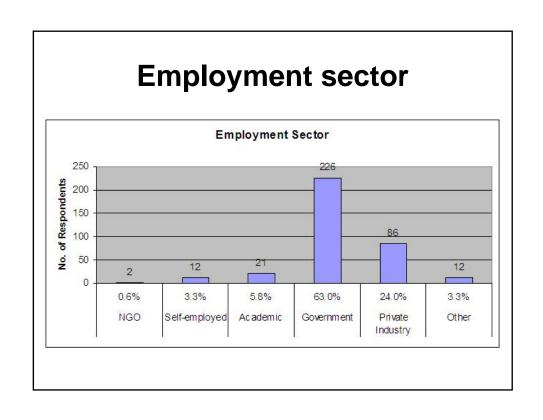


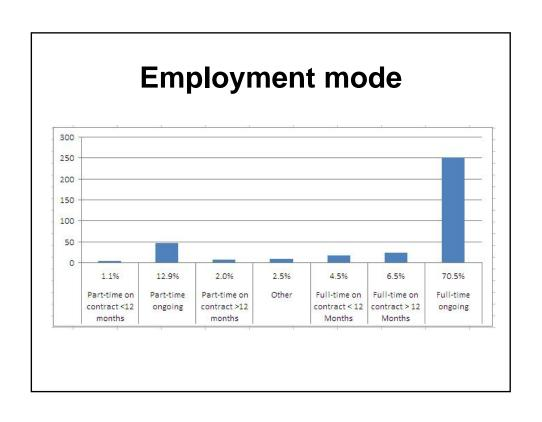


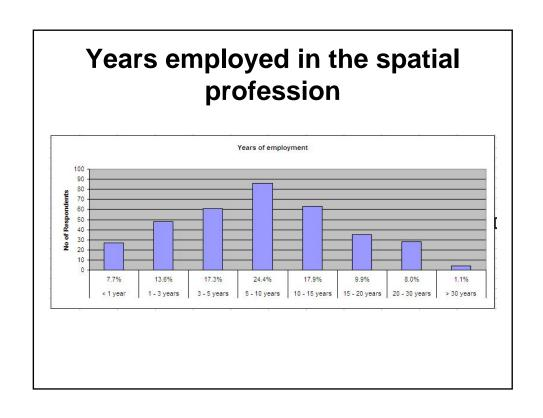


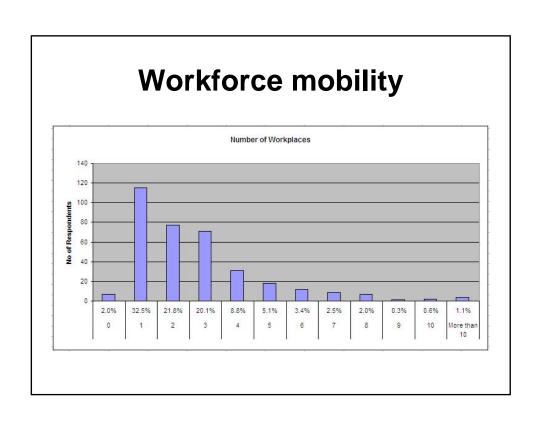


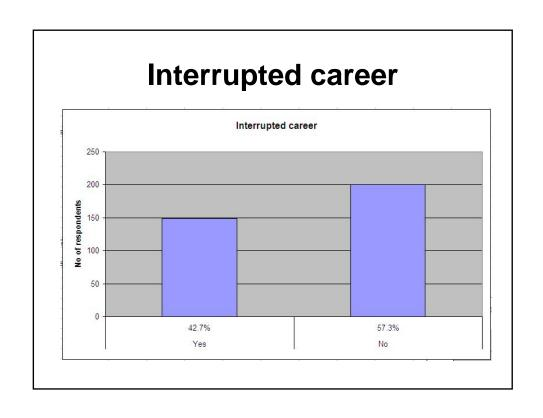
- Administration
- Just plain map requests
- Cultural mapping
- Education (GIS) Education, Asset Management GIS
- Engineering asset management, GIS Hydroecology
- GIS Project Management, Asset Management Marine
- Marketing Defence, Telecommunications current
- Analysis and remote sensing, Data Management
- Application Development, Geodatabases Spatial
- Information Management,
- Policy and strategy, Spatial Development/Integration
- Spatial Data Infrastructure, Spatial Policy
- Governance Framework Land Policy Geospatial

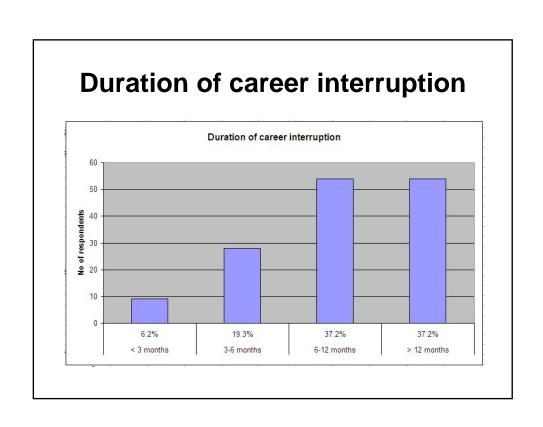






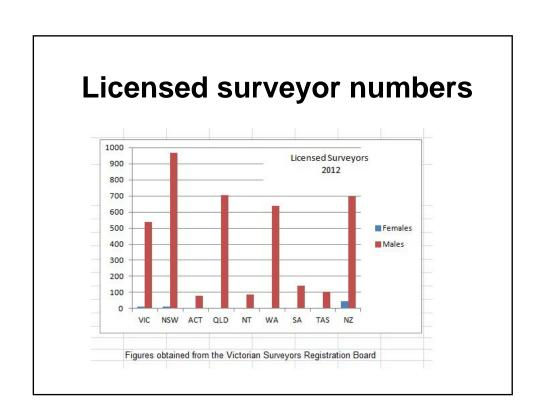


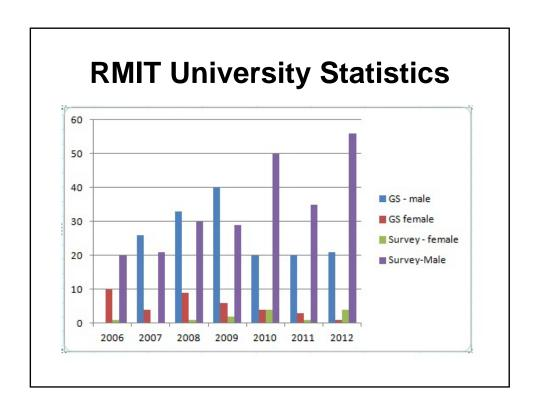




## How does the spatial industry compare to other industries?

- ICT 18% female
- Engineering less than 10%





What about other countries

Sweden has 50% women in survey positions

- Back to feminist jokes
- We need to think about our approach

# 43% of all statistics are worthless.

Thanks