Spatial Objects in the Domain Model of the Public Property Management System





GIS for the Police's Property Management Case study

TS02I - State Land Management, paper No 5807

Elzbieta Bielecka

Military University of Technology Faculty of Civil Engineering and Geodesy

F1G Working Week 2012, Rome, Italy, 6-10 May 2012



Fundamentals

A spatial database is a database that is optimized to store and query data that is related to objects located on the Earth's surface.

To process spatial data types (points, lines and polygons) additional functionality needs to be added for databases.

The ISO 19100 standards formulate methodology for spatial data modelling, maintenance, exchanging and publishing providing interoperability.

Elzbieta Bielecka, TS02I - Land Management, paper No 5807

3

Fundamentals

ISO 19103 – Conceptual schema language

ISO 19107 – Spatial schema

ISO 19109 - Rules for application schema

ISO 19110 - Methodology for feature cataloguing

ISO 19111 – Spatial referencing by coordinates

ISO 19125 - Simple Feature Access

ISO 19152 – Land Administration Domain Model (LADM)


.....

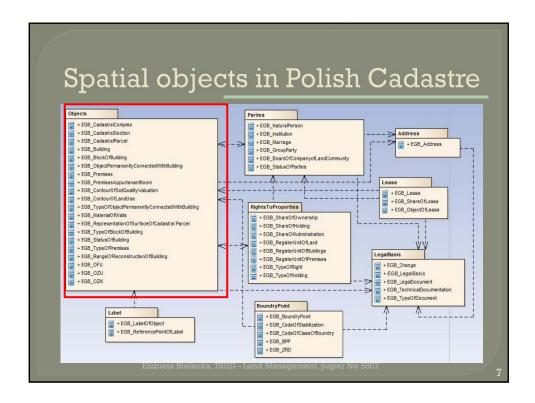
Geographic/spatial data - Data with implicit or explicit reference to a location relative to the Earth

Feature - abstraction of real world phenomena

Elzbieta Bielecka, TS02I - Land Management, paper No 5807







Property Management

Property management typically involves the managing of property that is owned by another party or entity.

Management of land and buildings and premises include activities such as:

- · keeping buildings in good condition,
- organizing the renting of property,
- preserve the value of the property while generating income.

Elzbieta Bielecka, TS02I - Land Management, paper No 5807

GIS for the Police's Property Mangement

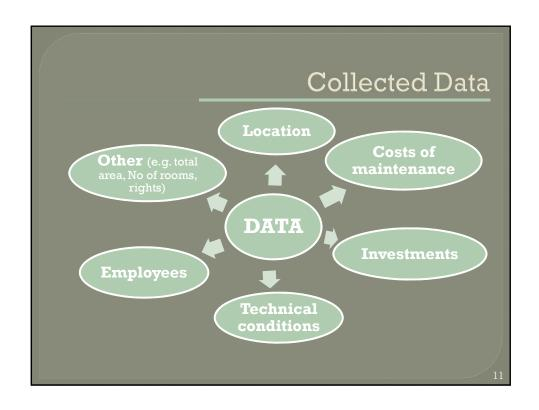
Aims of the System:

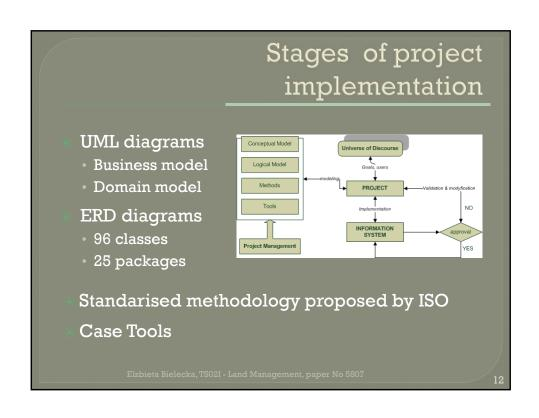
- 1. Significant increase in Police's property management.
- 2. Analysis /reporting of costs, expenses and form of rights of individual property.
- 3. Overall statistics and analysis.
- 4. Identification of redundant properties.
- 5. Multiuser access to the System.
- 6. Data security and protection.
- 7. Interoperability with other systems.

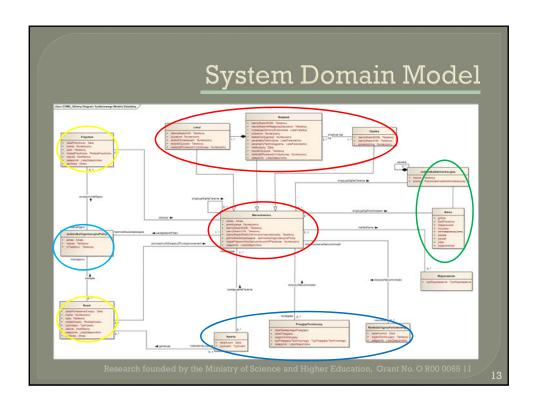
Elzbieta Bielecka, TS02I - Land Management, paper No 5807

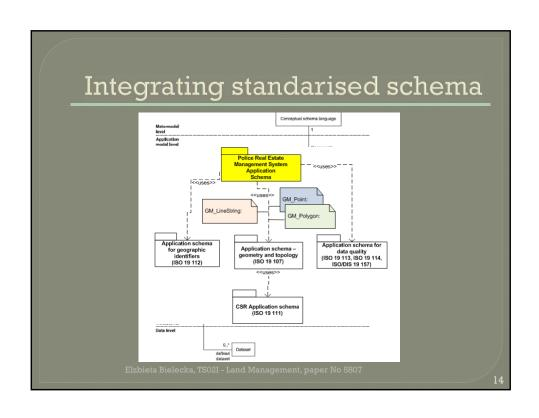
9

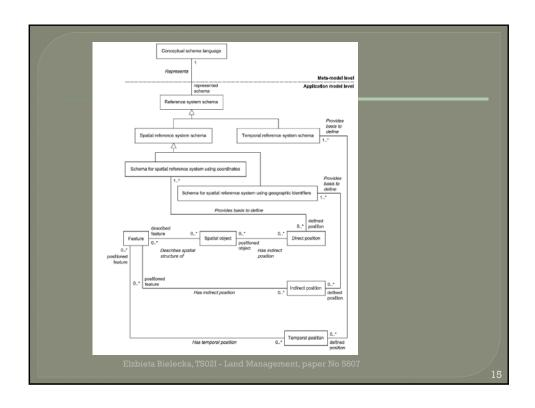
Basic Assumptios Modular structure - allows adapt to the increasing number of users, and facilitate the expansion of functionality GIS Section - Viewing location - Spatial analysis - update at every organizational level - tailored to the needs of the Police

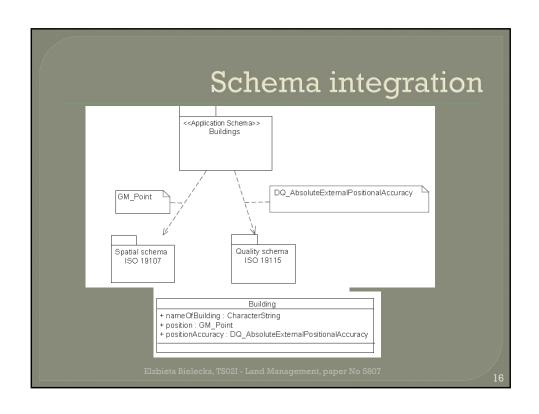






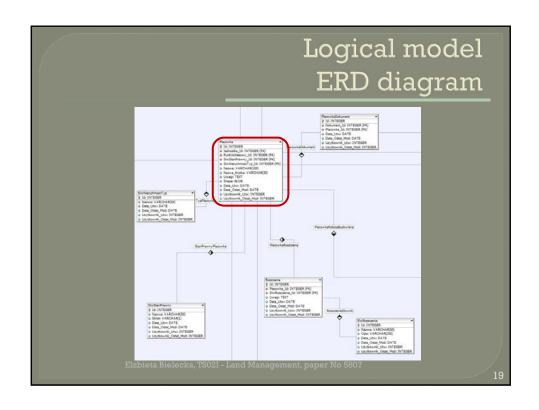


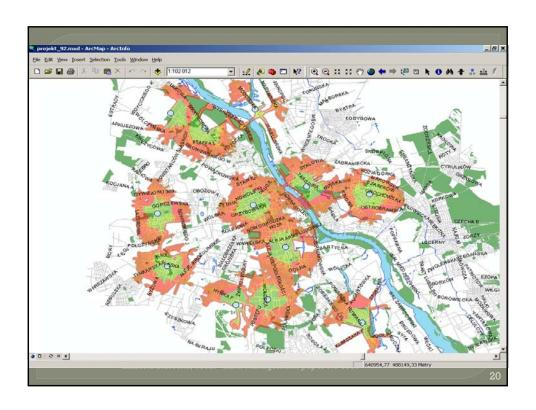




	Feature	e Catalogu		
ist of packages containing spatial objects				
	<u> </u>			
Package name	Object class	Spatial representation		
AdministrativeDivision	Voivodship (wojewodztwo)	polygon		
	County (powiat)	polygon		
	Commune (gmina)	polygon		
	Town	polygon		
	Street	linestring		
RealEstateAndLand	Parcel	polygon		
	Building	surface		
RestorationZone	RestorationZone	polygon		
PoliceBusinessObject	PoliceBusinessObject	point		
PoliceInstitution	PoliceInstitution	surface		

	Feature catalogue
	i catare cataregue
PoliceBusiness	Object
Attribute:	name
Type:	Character string
Definition:	Name of the Police business object
Description:	
Municipality:	0*
Attribute:	Id_inventory
Type:	Character string
Definition:	Inventory number
Description:	
Municipality:	1
Attribute:	Geometry
Type:	GM_Object
Definition:	Geometry of the Police Business Object
Description:	As much as possible, the geometry should be a single point
Municipality:	
Attribute:	beginLifespan
Type: Definition:	Data time
Definition:	Date and time at which this version of the spatial object was inserted or changed in the spatial data set.
Municipality:	1
Attribute:	endLifespan
Type:	Data time
Definition:	Date and time at which this version of the spatial object was
37 11 11	superseded or retired in the spatial data set.
Municipality:	<u> </u>





Conclusions

The ISO 19100 methodology provides a set of standardized application schema that should be implemented in user's application schema to ensure interoperability.

An application schema should be platform independent.

Spatial object are visualized in the map.

A number of spatial analyses could be done

21

Thank you for attention

ebielecka@wat.edu.pl

Research founded by the Ministry of Science and Higher Education, Grant No. O R00 0065 11

Elzbieta Bielecka, TS02I - Land Management, paper No 5807

2