
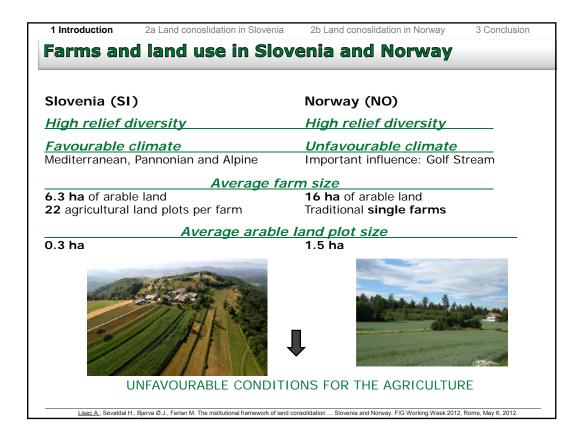
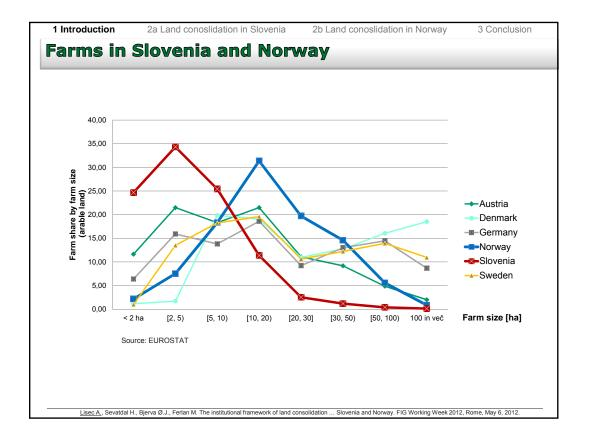


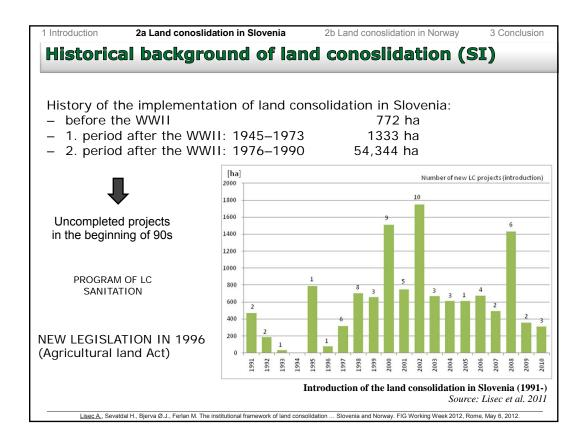
|                              | Slovenia (SI)                   | Norway (NO)               |  |
|------------------------------|---------------------------------|---------------------------|--|
| otal area                    | <u>20,273 km²</u>               | <u>323,787 km²*</u>       |  |
| gricultural land             | 27.8%                           | 3.2%                      |  |
| orest                        | 66.0%                           | 38.2%                     |  |
| Barren land                  | 0.7%                            | 44.4%                     |  |
| other land                   | 5.5%                            | 14.2%                     |  |
| Other data:                  |                                 |                           |  |
| Population (January 1, 2012) | 2,052,496                       | 4,985,500                 |  |
| Population density           | <u>99 inhab./km<sup>2</sup></u> | 15 inhab./km <sup>2</sup> |  |
| rable land per capita        | 0.08 ha                         | <u>0.18 ha</u>            |  |
| NATIO                        | NAL FOOD SECURITY               | 1                         |  |
|                              | *without Svalbard and Jan Mayen |                           |  |

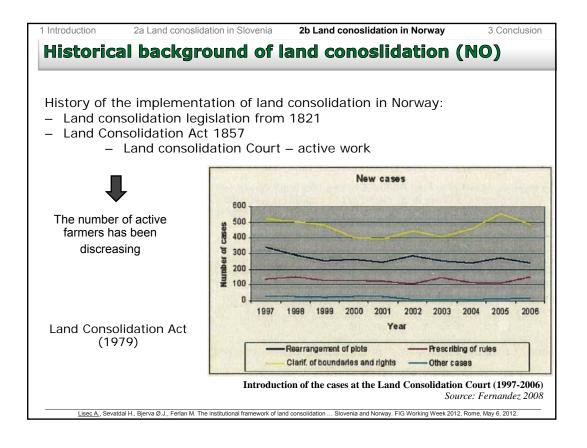


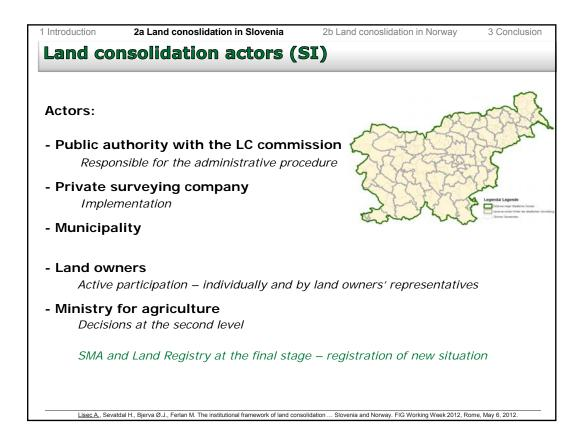


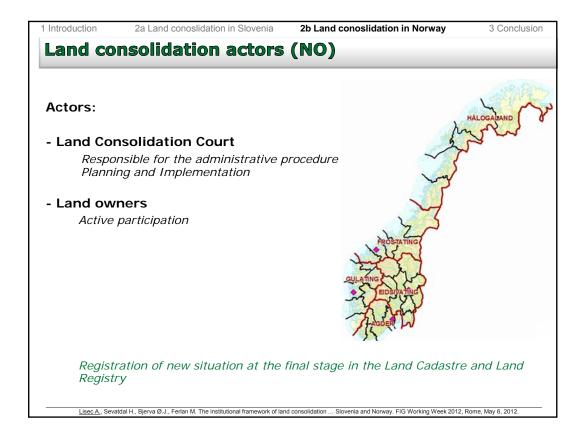


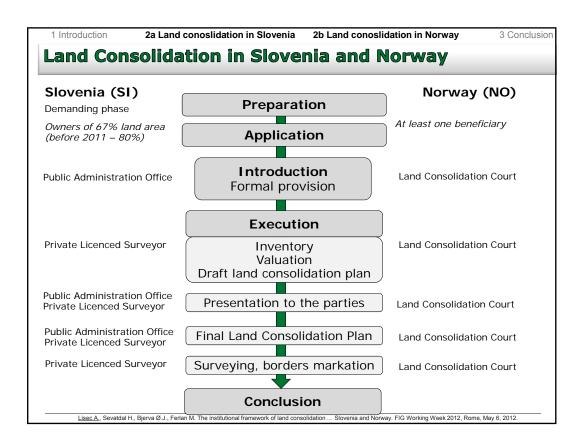












| LC study cases - Krog and Prigorica         |           |           |           |           |  |  |
|---|-----------|-----------|-----------|-----------|--|--|
|   |           |           |           |           |  |  |
| Area  |           |           |           |           |  |  |
|   | Before LC | After LC  | Before LC | After LC  |  |  |
| Number of land plots                        | 1132      | 541       | 4600      | 1160      |  |  |
| Average plot size                           | 3551 m2   | 8147 m2   | 867 m2    | 3444 m2   |  |  |
| Average number of land plots per land owner | 2,4       | 1,2       | 7         | 1,9       |  |  |
| Roads                                       | 73.795 m2 | 79.794 m2 | 12.350 m2 | 62.116 m2 |  |  |

