The Role of Land Professionals in Advancing GLTN Agenda

Prof. Stig Enemark

FIG Honorary President
Aalborg University, Denmark

FIG WORKING WEEK ROME, ITALY, 4 – 10 MAY 2012

The FIG Agenda ... A Journey




1996 FIG Statement on the Cadastre Concepts and standards




1996 Bogor Declaration FIG/UN initiative on the role of cadastral infrastructures



1998 Cadastre 2014 A FIG vision in six statements for future cadastre systems .



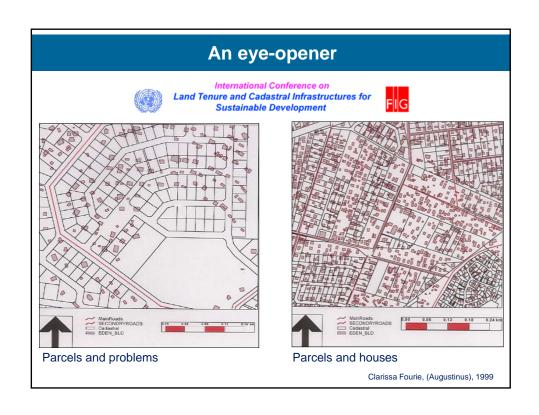
1999 Bathurst Decalaration FIG/UN initiative on land administration in support of sustainable development

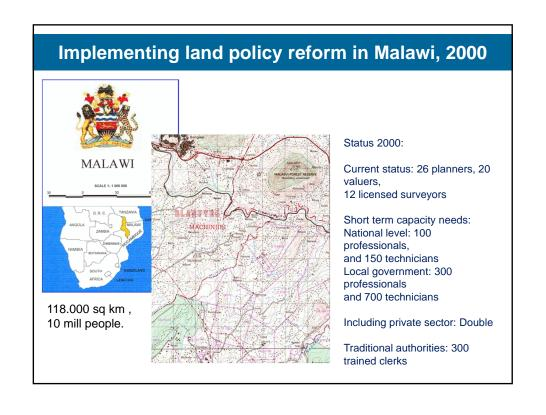


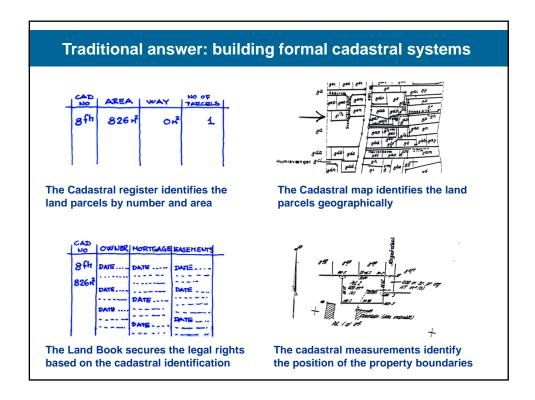
Extend system to poor


- Designed for middle class
- Poverty profile
- Cause of inequity and poverty
- Top down versus participatory


Clarissa Fourie (Augustinus), 1999



























Eviction, Cape Town, 2006



GLTN – setting a global aganeda

- There was a need to set a global agenda on secure of tenure for all
- GLTN managed to set this agendaa major achievement
- And all key players came on board very quickly...
- If GLTN was not created we would have to invent it!



The Role of FIG

- Professional Development
 - Global forum for professional discussions and interactions
 - Conferences, symposia, commission working groups,
- Institutional Development
 - Institutional support for educational and professional development at national and international level
- Global Development
 - Cooperation with international NGO's such as the UN agencies, World Bank, and sister organisations
 - Joint activities and common policy-making to reduce poverty and enforce sustainable development

Global Partnership – what is it?

- UN agencies have access to national governments and to setting an global agenda.
- But UN agencies will often depend on interest groups and NGO's for implementing this agenda.
- International NGO's like FIG have access to national associations and individual professionals
- But NGO's will often depend on the UN-agencies to determine the global agenda
- Global partnership will then establish the link that drives development for achieving the global agenda such as the MDGs.

The role of the land professionals


- Surveyors land professionals are the custodians of cadastral systems for managing the rights in land, land use and natural resources,
- The global agenda is about poverty alleviation and sustainable development – this all relates to land
- Therefore, the surveyors should interact with the UN agencies in support of the global agenda – such as the MDGs
- The surveyors the land professionals have a key role to play.

Partnership with the UN-HABITAT

MoU signed 2002

Strong partnership (from 2007) within the Global Land Tool Network (GLTN) on developing pro-poor land tools. Member of the GLTN International Advisory Board

- Project on Informal Development in Europe Case study on Albania and Greece (Chryssy Potsiou)
- Project on Gender Evaluation Criteria and training events in relation to the Africa Task Force (Diane Dumashie)
- 3. Project on the Social Tenure Domain Model in support of the GLTN agenda on continuum of land rights (with ITC, Chrit Lemmen, Jaap Zevenbergen).





WWW.GLTN.NET

The Partners (45) of the Global Land Tool Network accept and agree on:

- a) The values of the GLTN,
- b) Land tool development at scale/upscaleable,
- c) To lend financial and/ or knowledge input,
- d) To represent institutions, organisations or networks,
- e) Non commercial value.







GLTN partners are represented through IAB

The International Advisory Board:

- Chairperson
 Representative to UN-HABITAT Governing
 Board
- 2. Rural international civil societies International Land Coalition (ILC)
- 3. Urban international civil societies Huairou Commission
- 4. Bilateral organisations: Norway and Sweden
- 5. Multilateral organisations: World Bank
- International training and research institutions:
 International Institute for Geo-Information Science and Earth Observation (ITC)
- 7. International professional bodies: International Federation of Surveyors (FIG)

1. Informal urban development in Europe...



Informal development occurs in many developing countries throughout the world and the phenomenon is not a novel issue for Europe either, especially for the Southern and Eastern part of the region.

Important changes in the region over the last twenty years, like the establishment of free market economies and rapid urbanization, have increased informal development activities.

...Informal urban development in Europe

Informal development

Unplanned settlements and areas where housing is not in compliance with current planning and building regulations (unauthorized housing).


In Albania the illegal developments contain up to 25% of the population and 40% of the built-up area of major cities in which they are located.


Causes:

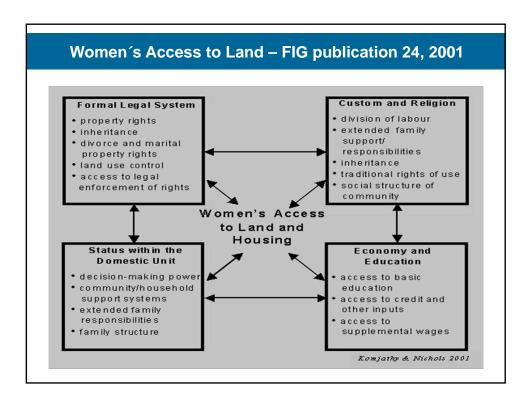
Inadequate planning & building control systems.

Implications of social and economic institutions in society.

Bad governance, corruption








Gender: A partnership approach


- GLTN is setting the agenda for developing gendered land tools at a global scale
 - Facilitating a gendered approach through global networking
- Grassroots organisations push for equity and human dignity at local level – the social lens
 - Making change agents understand the consequences of current social arrangements and the options for change.
- Land professionals push for sustainable and gendered land governance in support of the MDGs – the technical lens.
 Making change agents understand the consequences of current institutional arrangements and the options for change

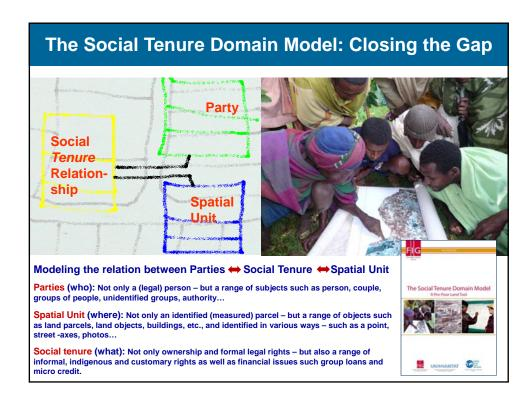
This may only be achieved in a partnership.



3. STDM - Limitations of Formal Cadastral Systems

- More than 70 per cent of the land in many developing countries are outside the formal systems of land registration and administration
- This relates especially to informal settlements and areas governed by customary tenure
- Traditional cadastral systems do not provide for security of tenure in these areas.
- More flexible systems are needed for identifying the various kind of social tenure that do exist in these areas.
- Such systems must be based on a global standard and must be manageable by the local community Itself.





Parties and responsibilities in developing the STDM

- UN-Habitat: Developing the STDM as a conceptual model within the Global Land Tool network (GLTN)
- FIG: Developing the Land Administration Domain Model (LADM) to be adopted as an ISO standard: Supporting development of the STDM as a special version of the LADM. Contracted by UN-Habitat to review the development process and the outcome.
- ITC: Contracted by UN-Habitat to develop the detailed concept, the technical specifications and a prototype for testing the model on real world data.
- World Bank: Funding a project for large scale testing of the STDM model in Ethiopia.

The benefit of STDM Supporting Sustainable Development

Providing flexible, unconventional land administration

Inclusion of all land through extension of existing LAS.

May start by community based mapping and enumeration processes of land and property rights.

Rights may be identified by traditional leaders or community based (crowd sourcing approaches).

Integration with formal LAS

Informal registration systems can be improved over time and eventually be integrated in formal the land administration systems.

New opportunities – new markets - for the land industry

By including all land new opportunities appear for data collection, registration, planning, and administration of these areas outside the formal LAS. New markets will appear for the land industry.

Fit-for purpose

Most developed countries have developed a country-wide spatial framework over centuries – mainly as large scale cadastral maps.

In most developing countries the cadastral coverage is less than 30 per cent and serving only the elite.

A country wide spatial framework should be developed using a fit-for-purpose approach – rather than being guided by high tech solutions and costly/time consuming field survey procedures.





Fit for purpose – new technologies



GatewingTrimple booth:


Computer controlled mini airplane mapping with 5 cm accuracy from 1500 m.

Cost: 50,000 EUR

From one solution and a few procedures to thousand of solutions and multiple procedures.


A continuum of accuracy

- Land administration systems and good land governance need a spatial framework to operate.
- In developing countries such a framework should be developed using a fit-for-purpose approach – while accuracy can be improved later.
- A fit-for-purpose approach includes the concept of "continuum of accuracy", a continuum land registration, a continuum of............



In conclusion...

- STDM is a pro-poor land tool aiming to include informal land rights into flexible, unconventional systems of land administration that eventually can be incorporated into a more formal system.
- This is the key tool for implementing the concept of a continuum of land rights.
 The tool is funded by GLTN, developed by ITC and and strongly supported by FIG.
- The role of FIG is about advocating this pro-poor tool from a professional point of view and to provide the professional environment for its implementation.



The FIG Agenda from Cadastre to Land Governance - Holding of rights to la - Economic aspects of - Control of land use at evelopment - Administering the people - Land Policy - Land Management - Good Governance and - Building the capacity to deal with this



SOME QUESTIONS

- From land measurement to land management What's next?
- From continuum of land rights to the *continuum of pro-poor and appropriate technical solutions?*
- Huge technical gaps *huge potential for land professionals?*
- Land professionals (particularly FIG) are instrumental in developing pro-poor land tools – but how to mainstream to industry and profession?
- How to mainstream good governance, gender sensitivity and grassroots participation to land professionals' work?
- Paradigm shift at the global level how about in country level operations? What is the role of land professionals?



UN@HABITAT