# **Building Integrated Land Information Systems and Development of NSDI**

Stig Jönsson Director General, Lantmäteriet

FIG Working Week 2008, Stockholm



# - 380 years of experience Lantmäteriet has been mapping Sweden since 1628. 1974 2008 LANTMÄTERIET

# Strategic goals



- An organization that is well known, open and inspires confidence
- An attractive place to work
- A leading service authority

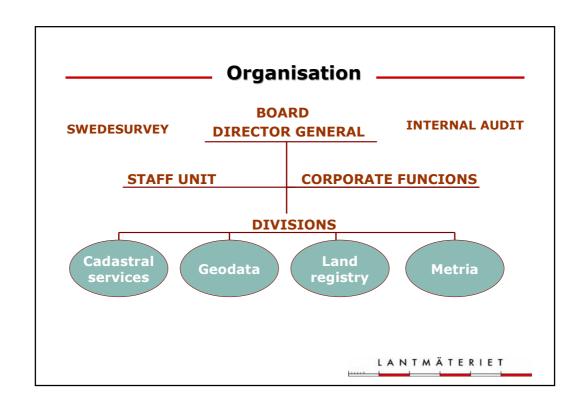


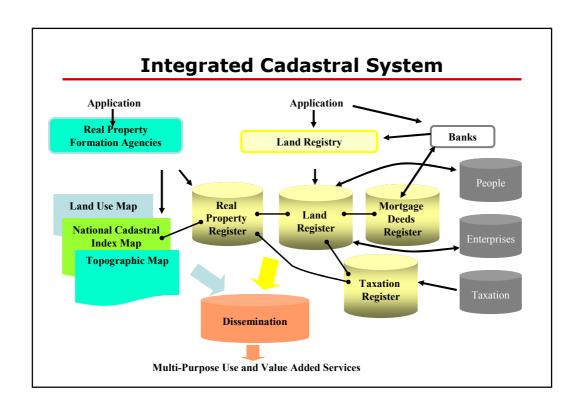
### **Directions**



- Stronger SDI coordination
- Development of the real property formation processes
- Integration of land registration
- More focussed services on a repayment basis







### **Cadastral services**



The procedure is characterised by co-operation between the interested parties concerned and the authorised officer who conducts the procedure.



### **New demands**



Secure transmission of electricity by utility easement procedures and handling of corridors along the transmission lines in forest areas

Improve road safety by giving rights for setting up wire railings or to arrange reallotments when a dangerous crossing road is taken away

Secure land use rights for setting up wind turbines.



### **Digital archives**

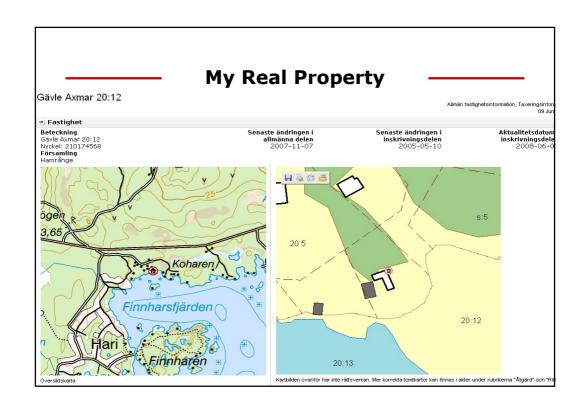


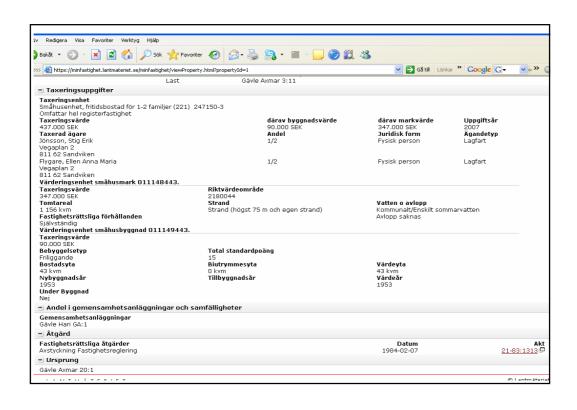
The archives consists of more than 2.5 million individual acts with totally over 50 million pages and maps.

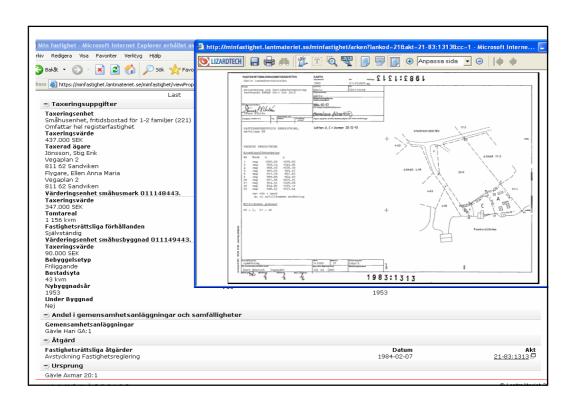
The digitalization of the archives and the setting up of efficient access tools creates

- Cost savings within the real property formation process
- Satisfy the great interest from professionals and the public to get easy access to the information
- Reduce the costs for archives and maintenance of the documents.











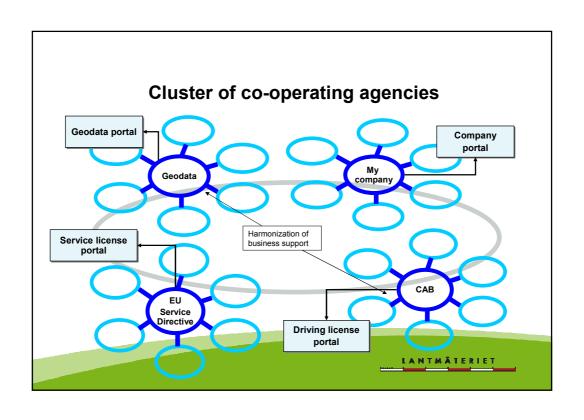


# **Strategic goal for Export of Services**

Providing know-how and experiences in land management worldwide for sustainable development, poverty reduction and economic growth







### **Important decisions**

- The coordinating responsibility of the National Land Survey of Sweden
- The Geodata Advisory Board
- A national strategy for the provision of data within the geodata field
- Government's action plan on e-Government



### **Action areas**



- 1. Cooperation in networks
- 2. Structuring the information
- 3. Technical infrastructure
- 4. National metadata catalogue
- 5. Geodetic reference system
- 6. Research, development and education
- 7. Legal framework
- 8. Financing and pricing



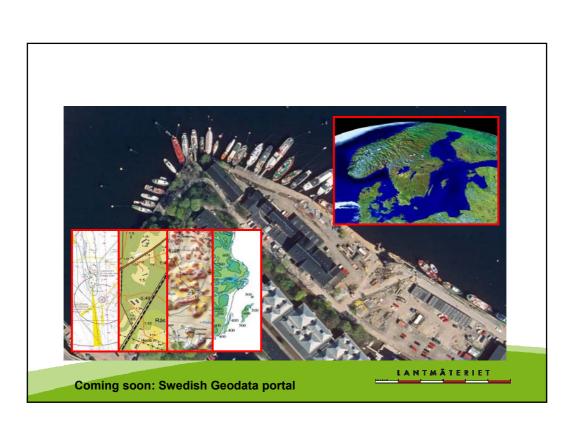
## **Increased cooperation**

- The establishment of the Geodata project
- The development of a common business model
- User oriented
- Increase public/private cooperation
- Increase growth and competitiveness

LANTMÄTERIET

• Common rules





# Cooperation – an important precondition!



# We are on the way...

- A wide support
- Better understanding for the need of actions
- The EC-directive INSPIRE implies great demands
- Long-term approach
- Strong link to e-governance
- Willingness of the actors is crucial

LANTMÄTERIET