Spatial Innovation & Good Practice Forum

Korean Good Practice:

Spatial Information Open Platform & Its Applications

LX KCSC

Manager

Minchul Lee

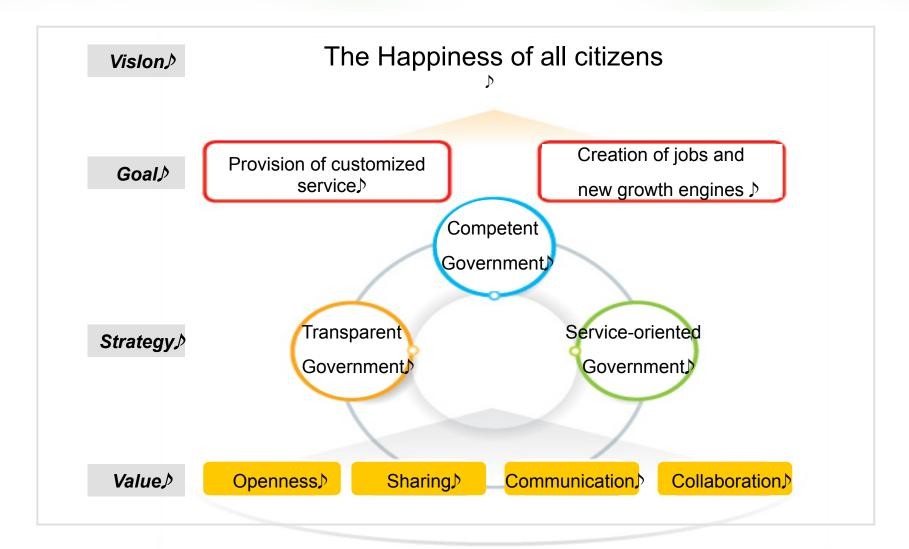
March 28, 2014





Trend of Korean Governance



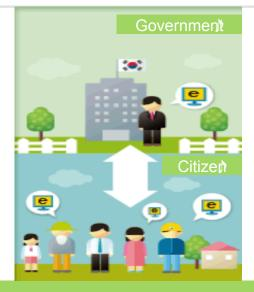




Paradigm Shift in Land Administration









Before 2000s

2000-2010

Present

- ❖ Paper-based map and attribute
- Rare use of spatial information for other purposes
- ❖ Informatization
- Wide use of spatial information in public sectors
- Convergence of spatial information with other industries
 - ❖ Security-oriented spatial service (in Real-time)



What is Spatial Information Open Platform(SIOP)?

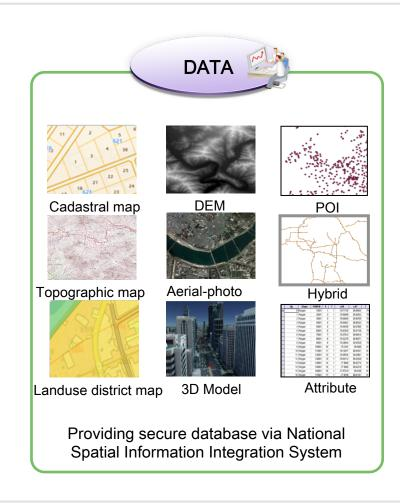


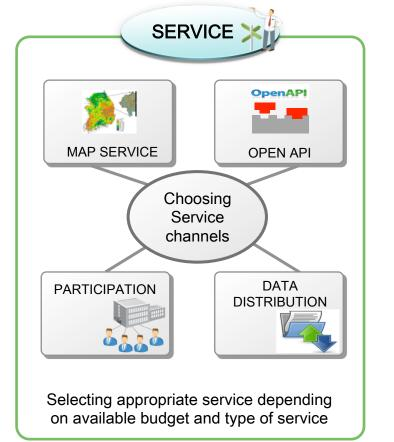




Data sets and Services of SIOP









Example Developed Using SIOP



Security-oriented Mobile App. ▶

Disaster Map Service

- Push reminder of weather and flood
- Uploading real-time opinion by citizen
- Display of frequently flooded areas
- ❖ Short-cut to shelters

Land Information Service

- ❖ Land information request to LX
- Cadastral map, aerial photo, maps, and description provided
- ❖ Service completed in a day



Frequently occurred flood

Frauds in real estate transaction

Mobile device widely distributed

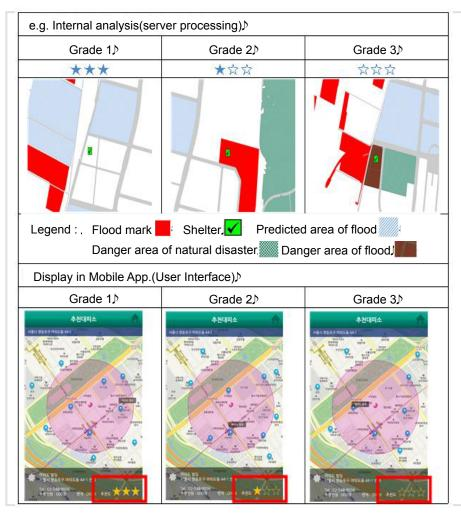
Background





Two-way Disaster Map Service





Directing optimum shelters, referring to spatial data and analysis

Referred Data

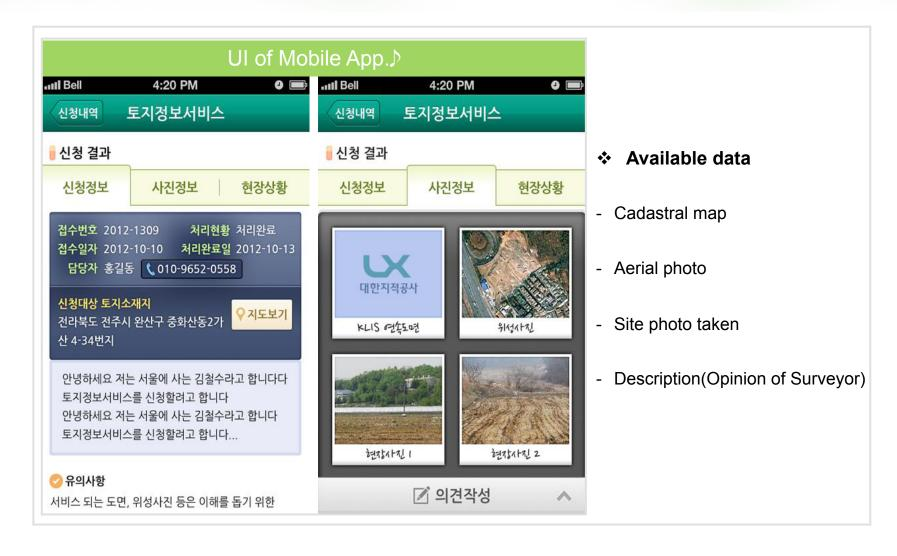
- Flood Mark Map(acquisited by LX)
- Flood Danger Map(by NEMA)
- Natural Disaster Danger Map(by NEMA)

* NEMA: National Emergency Management Agency



Land Information Service

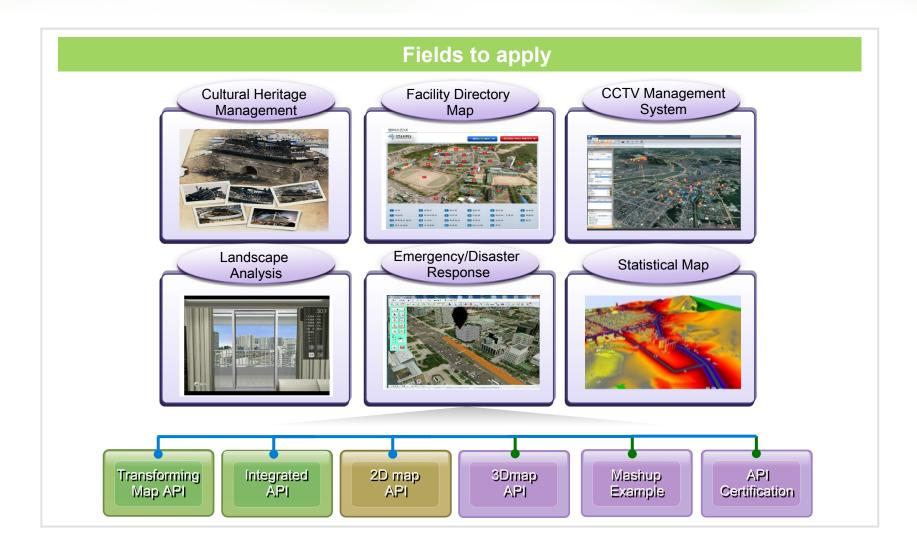






Other Applications







Things To Be Improved



Limited spatial data sets of SIOP

❖ Integrating all data managed by ministries into a single platform

Newly establishing and updating existing spatial data





Thank you for your attention.

