

### Regional Committee of United Nations Global Geospatial Information Management for Asia and the Pacific (UN-GGIM-AP)



**Established by a United Nations Resolution** 

# In Support of Responsible Governance and Sustainable Development: UN-GGIM-AP Activities

Dr. Li, Pengde President, UN-GGIM-AP Deputy Administrator, NASG

> Suva, Fiji 18-20 September 2013

#### **Contents**

1. Sustainable Development

2. Responsible Governance

3. UN-GGIM-AP Roles

4. Suggested Actions

#### **Uniqueness of Pacific Islands**



#### Pacific Plan since 2005





#### The 44th Pacific Islands Forum

Majuro, Marshall Islands 3-6 Sept. 2013



Climate Change



Sustainable Economy



International Cooperation



Regional
Coordination

#### Challenges for Sustainable Development



Green Energy



Communication Network



Urbanization



**Ecology Fragility** 



**Tropical Agriculture** 



**Rain Forest** 



Environment Protection

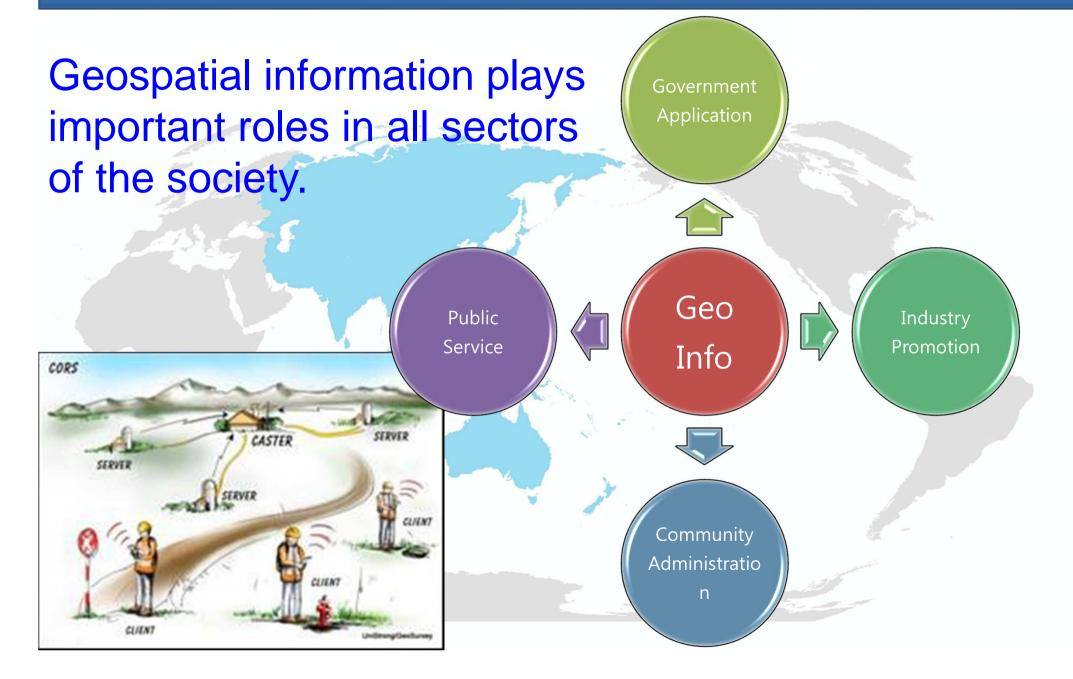


Harbor and Airport

#### Challenges to Responsible Governance



#### **Geospatially Enabled Governance**



#### **Geospatial Capacity Building**

# Locating

Basic survey

Cadastral survey
Standards

Navigation

Marine survey

Disaster response

Geo-reference

#### **Coordination and Cooperation**



#### **UN-GGIM-AP: Who We Are**



#### **UN-GGIM-AP Members**

AFGHANISTA	AMERICAN SAMOA	ARMENIA	AUSTRALIA
AZERBAIJAN	BANGLADESH	BHUTAN	BRUNEI DARUSSALA
CAMBODIA	CHINA	COOKISLANDS	FUI
FRENCH POLYNESIA	GUAM	HONGT KONG, CHINA	INDIA
INDONESIA	IRAN	JAPAN	KAZAKHSTAN
KIRIBATI	KOREA (NORTH)	KOREA (SOUTH)	KYRGYZSTAN
LAOS	MACAO, CHINA	MALAYSIA	MALDIVES
MARSHALL ISLANDS	MICRONESIA	MONGOLIA	MYANMAR
NAURU	NEPAL	NEW CALEDONIA	NEW ZEALAND
NIUE	NORTHERN MARIANAS	PAKISTAN	PALAU
PAPUA NEW GUINEA	PHILIPPINES	RUSSIAN FEDERATION	SAMOA
SINGAPORE	SOLOMON ISLANDS	SRI LANKA	TAJIKISTAN
THAILAND	TIMOR LESTE	TONGA	TURKMENISTAN
TUVALU	UZBEKISTAN	VANUATU	VIETNAM





































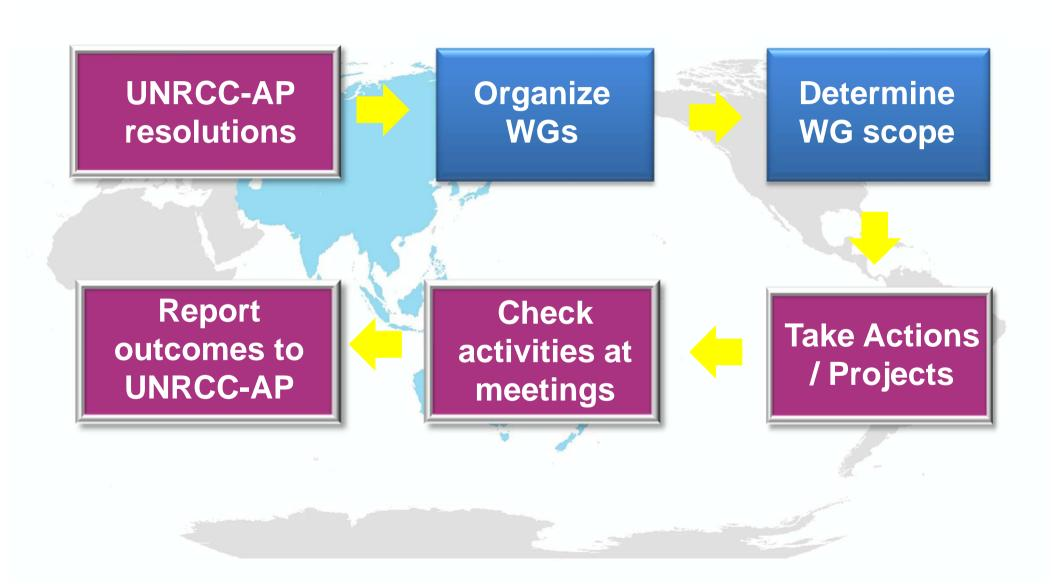








#### **UN-GGIM-AP Work Process**



#### **UN-GGIM-AP Working Groups**

In order to implement the resolutions of the 19th UNRCC-AP,
 Working Groups have been organized for Year 2012-2015

**Geodetic reference framework** for sustainable development



- Geodetic framework
- 2. Data Sharing and integration for disaster management
- 3. Acquisition and maintenance of place-based information
- 4. Web/Cloud-based services for the delivery of geospatial information
- 5. Capability to deliver and use geospatial information
- 6. Usefulness and benefits of geospatial information
- 7. Shared statement of ethical principles
- Coordination between regional and global initiatives on geospatial information management
- 9. Twentieth United Nations Regional Cartographic Conference for Asia and the Pacific

Data sharing and integration for disaster management

Place-based information management for economic growth

#### Regional Reference Frame (APREF)

 To create and maintain a densely realized and accurate geodetic framework, based on continuous observation and analysis of GNSS data

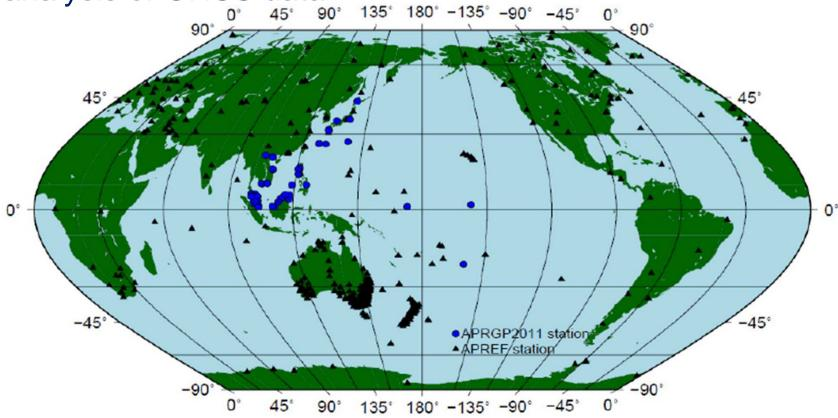


Figure 1: APRGP and APREF stations in the APRGP 2011 GPS campaign analysis.

#### **Land Administration Forums**

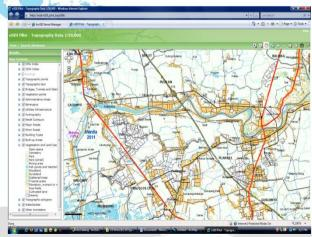
- Growing recognition that land administration with geospatial information is vital for responsible governance and sustainable development.
- Four forums have been convened to share land administration issues, best practices and experiences.



#### Geospatial Support for Disaster Management

- Australia-Indonesia Facility for Disaster Reduction (AIFDR)
- Technical assistance in efficient spatial data delivery to DM agencies
- International Training Workshop on Geospatial Support for Disaster
   Management
- Chengdu Forum on UN-GGIM with the theme of Urban Hazard Mapping to be held on 15-17 October 2013 in Chengdu, China







#### **Conferences and Symposia**




#### **Geospatial Capacity Survey**

No.	Country/Region	Projects	Catalog/Clearinghouse	Status/ Schedule
1	Australia	ASDI	ASDD	Finished
2	Bangladesh			
3	Brunei	SSDI	Geo-Portal	2012
4	China	Digital China Geo-spatial Framework	Geo-information public service platform	Finished
5	Hongkong,China		GIS metadata catalogue	Finished
6	Indonesia	Ina-SDI	National Geospatial Portal	On going
7	Iran	national Geo-portal		On going
8	Japan	FGD, Digital Japan	Geographic Information Clearinghouse	Finished
9	Korea	Master Plan of National Spatial Data Policy	National Spatial Data Distribution Center	finished
10	Laos			
11	Macao, China	Geospatial Information Sharing Infrastructure		In planning
12	Malaysia	MyGDI	Geospatial Data Center	Finished and Continue
13	Mongolia			
14	New Zealand	Many	Geodata.govt	Finished
15	Nepal	NGIIP		Initiated in 2002
16	Philippines	PGP		On going
17	Singapore	Singapore Geospatial Collaboration Environment	Geo-Space portal	Finished
18	Sri Lanka			
19	Vietnam			

#### **Advantages of Member Countries**



















#### China-UN Trust Fund for Technical Cooperation

Geospatial Information Management Capacity Development in China and other Developing Countries (US\$800,000 per year for 5 years 2013-2017)

Workshops

In China and other developing countries

Sponsoring fellowships

Work experience in

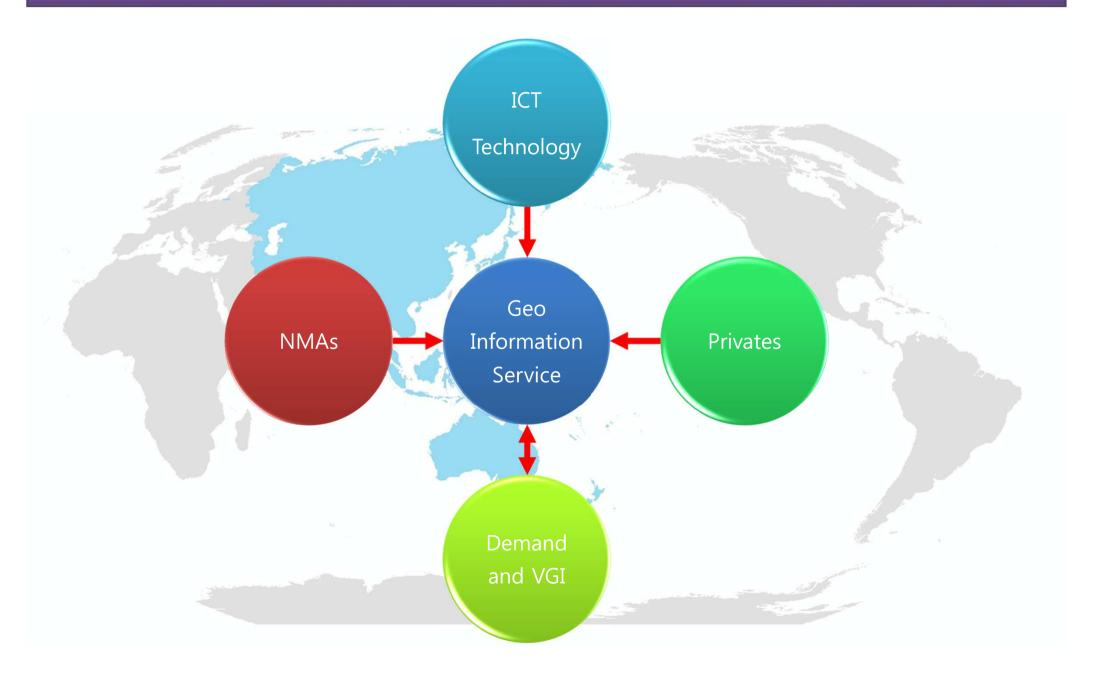
Short-term consultancies

For developing countries

Study visits

Financial aids

#### Forces Driving Geospatial Community



#### **Needs of Pacific Islands**













#### Cooperation for Capacity Development

Your involvement is very important!



**National Issues** 

**APREF** 

Data sharing

Place-based management

**UN-GGIM-AP** 

#### Suggested Actions for Islands States

Technology cooperation

Consulting, HW/SW

Staff training

Managers, Engineers, Scientists

GNSS and Geo-Reference

Unified Geo-datum, CORS Network

Land administration

Surveying, registration, planning

Geo Web Portal

GIS, web map, PDA

Marine survey

Sea bed, Beach, navigating

## In Support of Responsible Governance and Sustainable Development

# More Participation High Attention Real Actions

For Geospatial Capacity Development

Thank you