







Open Symposium

30th Korean Cadastral Seminar & Commission 7 Annual Meeting 2007 "Good practice in Cadastre and Land registry"

Modern Real Estate Cadastre as Part of Geodata Infrastructure in Korea and Germany

Taikjin KIM, Hans KNOOP, Jaeone LEE, Seonghwa LEE

Monday 21 May 2007, Grand Ballroom, COEX Centre, Seoul

Agenda



- 1. Introduction
- 2. History of Cadastral System in Korea
- 3. Situation and Problems of Cadastral System in Korea
- 4. Historical Development in Germany
- 5. German System of Land Registration and Geodata Infrastructure (GDI)
- 6. Conclusion

Introduction



Establish of the modern Korean Cadastral System

The problem of discrepancy between actual boundary

Contribute to solve the problems occurred

Complete set of Cadastre as a Part of Geodata Infrastructure

Activities of Cadastral Reform Project in Korea

History – Cadastral Act...



1910	Enactment land survey regulation
1918	Enactment forests and fields survey regulation
1943	Enactment of Land Tax Regulation
1950	Enactment of Cadastral Act
1974	Full amendment of Cadastral Act
1986 ~2006	Partial amendment of Cadastral Act

Organization of cadastre Division



MOGAHA

(31.12.2006)

1 special city Seoul 6 urban districts : Pusan, ...

9 Provinz: Gyeonggi,

25 district

49 City/county/district

186 city/county/district



The Situation and Problems of Cadastral System

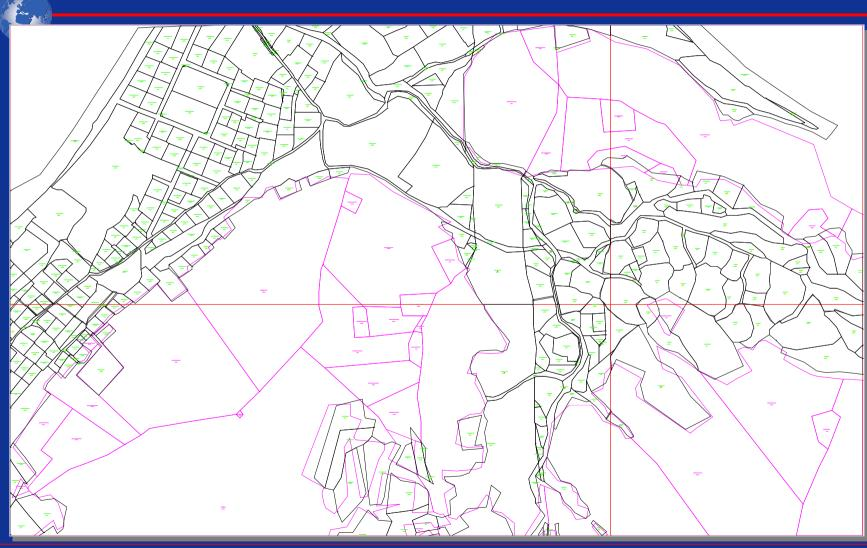
- Cadastral survey control Points
- Registration Conversion in Cadastral map and Forest map
- Diversified scales of cadastral maps
- Problems of parcel numbering system
- Insufficiency of cadastral data
- Responsibilities of different Organizations

Cadastral survey Control Points



×

Registration Conversion in Cadastral map and Forest map



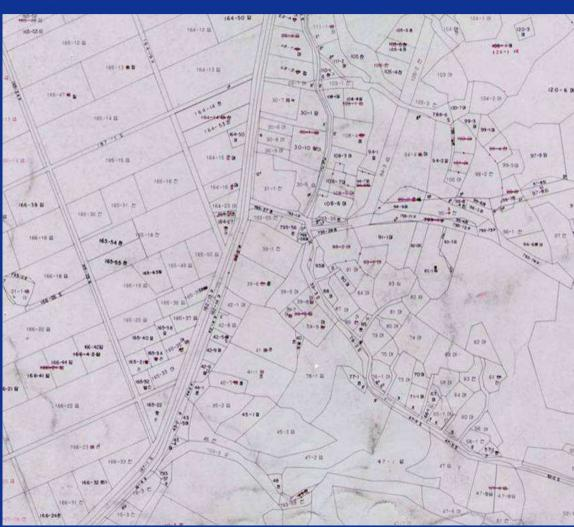
Diversified scales of cadastral maps



X SEE XXXXX XXXXX X SEE XXXXX XXXXX X X X X X X X X X X X X	
× See NXXXX XXXXX	

Problems of parcel numbering system





The rapid development of the cities

- New Registration
- Registration Conversion
- Partition
- Annexation
- Land Category change
- Scale change
- Urban Land development project
- etc....





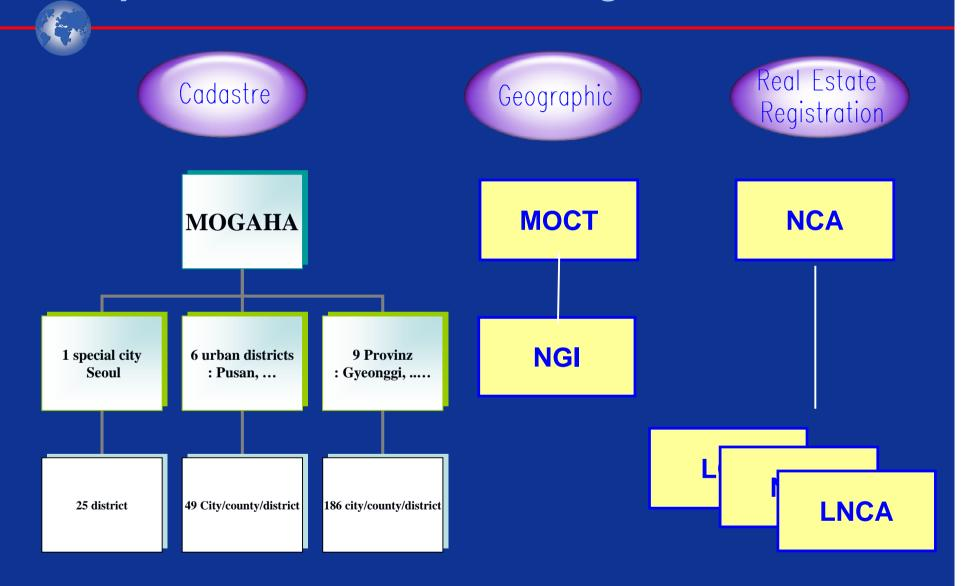
Cadastre record has limited register information

Little amount of the information



People's requirement about cadastre information is getting diversity

Responsibilities of different Organizations





Cadastre, Geobasisdata and GSDI in Germany

- Traditional Records Development since 18th century
- First Generation of Geoinformationsystem 1971
- Second Generation, the AAA-System (AFIS/ALKIS/ATKIS), Paradigm Shift 1997
- Application of ISO/TC 211 Standards
- Contribution for GSDI (like INSPIRE)



Traditional Land Records – Different Origines

Real Estate Cadastre

- Inventory of all real estate, valuation
- Geometric (graphical)
 data, boundaries,
 alphanumericical data,
 land use, data on
 ownership,
 topographic features ...
 in ALB parcel-related
- in ALK layer-structured

State Survey

- Data on the whole state territory
- with topographic items and
- information on terrain
- in ATKIS object-related: settlements, traffic, waters, vegetation, areas, land forms...



Historical and Legal Development in Germany

STATE SURVEY

18th Century

- Trigonometry
- Topography
- CartographyMilitary mapping

CADASTRE

18th and 19th Century

- Land Distribution and Registering
 19th Century
- Tax Cadastre

Cadastre has to be referred and connected to State Survey (Central Order)

1900

German Civil Code (Bürgerliches Gesetzbuch):
Official Landregistration (Grundbuch) with
Cadastre (Map and alphanumerical data) as
reference – legally to be kept complete and
updated, and in permanent coincidence



History (II) of Landregistration

Real Estate Cadastre

- Starting as Tax Cadastre, later Property Cadastre (1900)
- Official register (reference) for Landregister (de facto since 1872) since 1900
- Nowadays: Multipurpose Cadastre
- as well Basis for all spatial related Informationsystems



Landregister (I)

Registration of rights and equated rights on parcels (since 1900)

- Title
- Data of Real Estate
- Section I: Owner
- Section II: Restrictions
- Section III: Mortgages



Landregister (II)

Effect of Landregistration (since 1900)

- Precondition of every acquisition of real estate
- Registration compulsory
- Principle of application
- Principle of registration
- "Garantie" for correctness of data (§ 891 BGB)
- "Public trust"of contents and form(§ 892 BGB)



System of Landregistration



Section 1

Original data of Landregister Ownership

Data

Register of Real Estate

Original data of Real Estate

← Rea

Real Estate
Data

PERMANENTLY IN COINCIDENCE!



Historical and Technical Development

- 1924 | Committee for Surveying, Mapping and Cadastre
 - Implemementation of Gauß-Krüger-System
 - Cadastre to be referred to State Survey
 - Unification of Cadastre and State Survery definitely
- 1934 New Basic Law for Surveying and Cadastre for all (larger) Germany
 - Verification and Standardization
 - Organization
 - Laws/Legal/Technical Regulations
 - Assessment for Tax Implementation
 - Control Network
 - → ONE GERMAN SYSTEM (until today)





1950 Federal Republic of Germany

AdV and 10 States and Federal Agency (IfAG)

1971 Development of First German Geoinformationsystem

(Cadastre (ALB, ALK) and Topography (ATKIS))

03.10.1990 *Reunification* AdV 16 States + Federal Agency (IfAG, BKG) - 11/89

Second Generation of Geoinformationsystems for combined and unified Controlnetwork, Cadastre and Topography

(AFIS/ALKIS/ATKIS) by AdV

→ Geobasisdata GSDI

1997



Traditional and Current Land Records

Real Estate Cadastre

- Inventory of all real estate, valuation
- Geometric (graphical)
 data, boundaries,
 alphanumerical data,
 land use, data on
 ownership,
 topographic features ...
 in ALB parcel-related
- in ALK layer-structured

State Survey

- Data on the whole state territory
- with topographic items and
- information on terrain
- in ATKIS object-related: settlements, traffic, waters, vegetation, areas, land forms

Real Estate Cadastre in Germany



Real Estate Cadastre

Real Estate Book (ALB, alphanumerical data)

- Identifier of parcel
- Coordinate of parcel
- Location
- Area
- Real Use
- Public legal data (Soil Assessment)
- Other data

Real Estate Map (ALK, geometric data)

- Presentation of parcels, exact in location and scale
- Parcel boundaries
- Real Use
- Results of Soil
 Assessment
- Public restrictions
- Other Data

Surveying data (elements)

- Calculated coordinates
- Results of surveying activities
- Not for public information



The conception of the project "ALK" - 1971

 A common project of all (old) Federal States of Germany steered by the Working Committee of the Surveying Authorities of all States (AdV)



• 1971 theoretical concept:

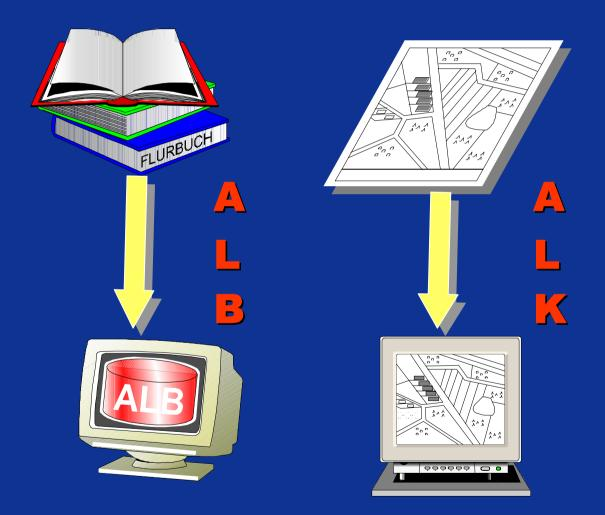
Adopted 1973: automated real estate register (ALB)

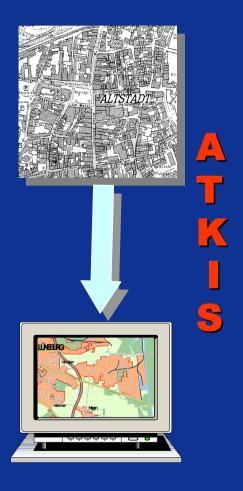
and 1975: automated real estate map (ALK)

- They developed uniform principles for establishment and maintenance of the ALK
- The ALK is generally based on the information given by the already established analogue real estate map and updated by results obtained from actual real estate survey.

Conversion of Paper-Based Maps To Digital Datasets in Germany (from 1971)







Paradigm Shift





Since 1997: Concept of AdV for

Modelling of Geoinformation of the Official Surveying and Mapping"

- Integration of Cadastre Map and Register (ALK and ALB)
- Harmonisation of Cadastre and Topographic Mapping (ALKIS-ATKIS)

Cornerstones

- Integrated maintenance of graphic data and descriptive data
- Constant object view
- Data maintenance without redundancies
- User profile according to data protection legislation
- Focus on customers
- Economicalness of the concept



Target System

Uniform geospatial base datasets for Germany Only one data model for

Spatial Reference System 🔥

Real Estate Cadastre

AFIS

A ALKIS

Topography

ATKIS

3A - base schema, one 3A - application schema

NAS = standard-based data exchange format

Co-ordinated data capture, maintenance and supply/delivery

Geospatial Base Data Information Management (GIM) Implementation (stage-wise realisation)





Standard based data exchange Interface (NAS)



ISO 19109 rules for applic. schema NAS (XML Schema)

GML 3.0 / WFS 1.0/ FE 1.0

19118 Level 1

Feature catalogue (HTML, RTF)

Feature catalogue (XML)

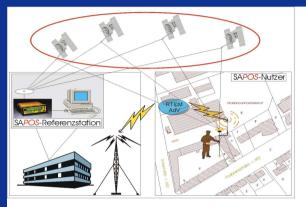
ISO 19110 atalogu<mark>e</mark>

UML application schema

ISO 19107 – 19115 spatial schema, spatial reference by coord., temporal schema, meta data

ISO 19103 modelling language

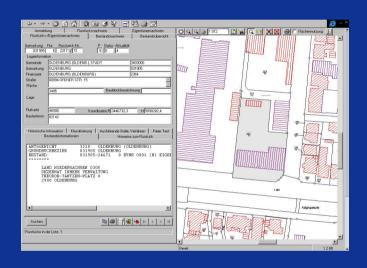




AFIS

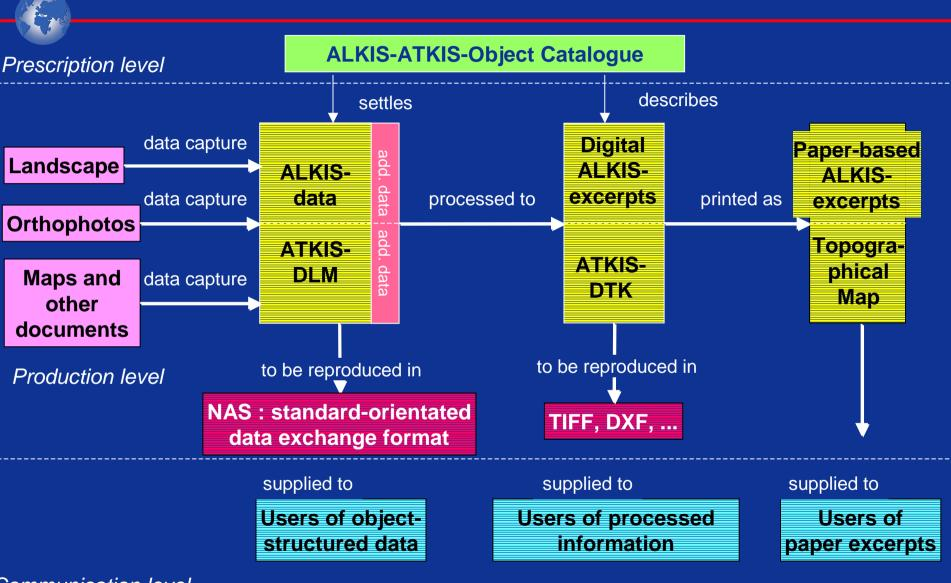






ATKIS

ALKIS®/ATKIS® - Reference Model



Uniform Geospatial Base Data





AFIS

Substantial Structural Facilities without buildings and dwellings

Land Use + Special Vegetation
Terrain Contours



Land Parcels

Information on Ownership

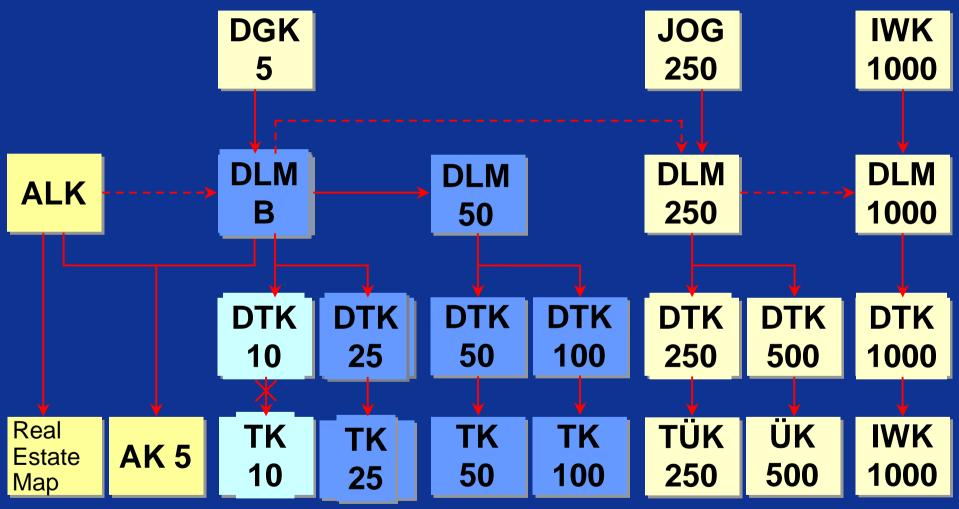
Buildings and Dwellings

Public Restrictions, Encumbrances or other features

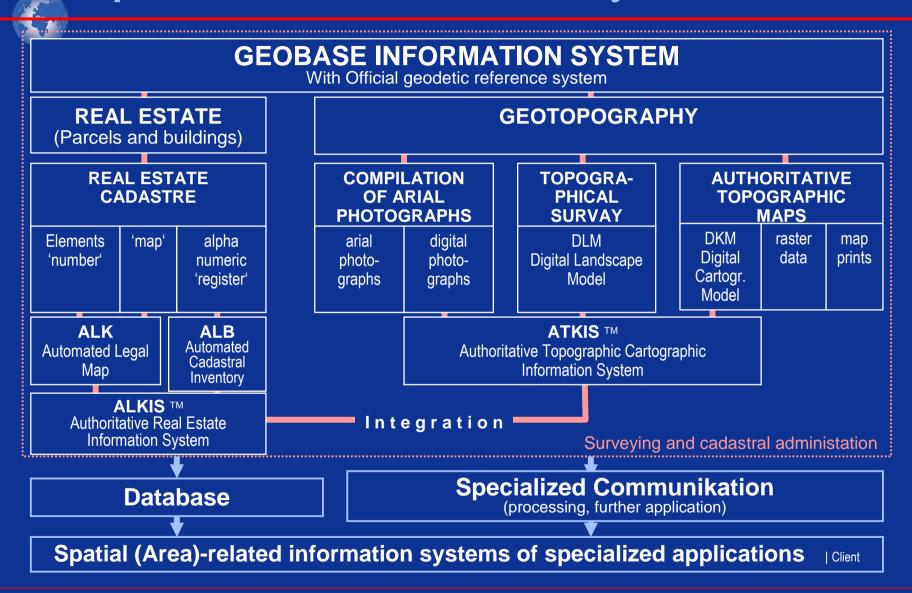


Products derived from ALK / ALKIS and ATKIS



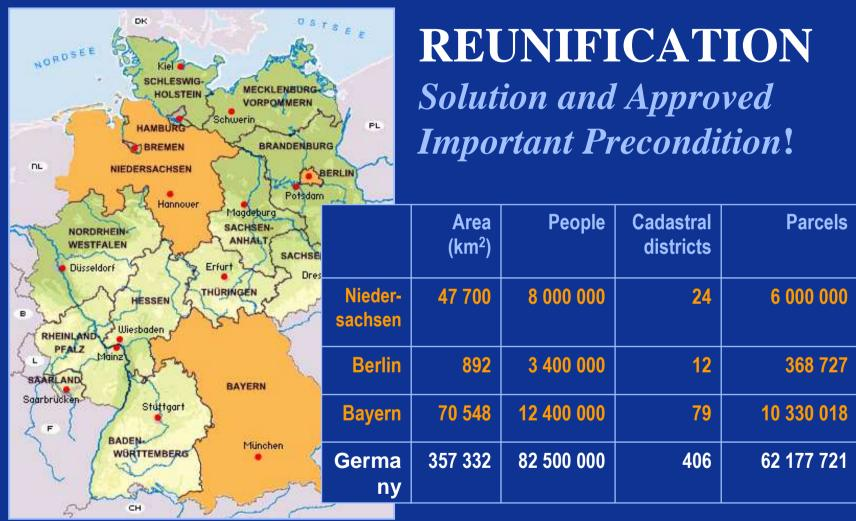


Spatial-Related Information System





Federal Public of Germany



Conclusion



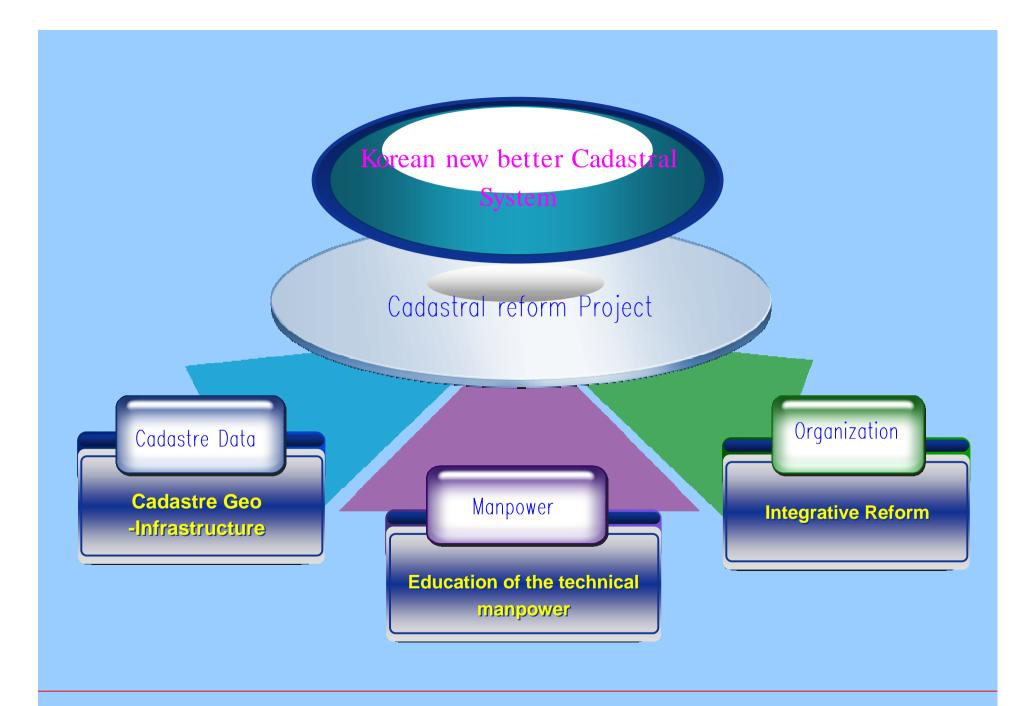
Cadastre

One of the country's basic registers

Based on land surveys and decisions by authorities

Public register

Develop an integrated system.....



Thank you!



Questions and Discussions

Taikjin KIM ktjmoha@mogaha.go.kr

Hans KNOOP
hans.knoop@gmx.de
hans.knoop@t-online.de

Jaeone LEE leejo@dau.ac.kr

Seonghwa LEE Ish0817@mogaha.go.kr