
LAND ADMINISTRATION SYSTEM IN LITHUANIA,

Seoul, Korea

18-23 May, 2007



New e-services for Land Administration in Lithuania

Romualdas Kasperavicius Deputy Director, SECR

E-mail: kasper@registrucentras.lt

LITHUANIAN REAL PROPERTY CADASTRE AND REGISTER

Unified

- Property objects and rights in single organization and single system
- Land and constructions (houses, apartments, premises, utilities, roads, railways, etc.) in single system
- Value information is in the same single system
- State and private properties are treated equally

Centralized

- Central data bank for the whole country
- Legal status has data only in central data bank

Digital

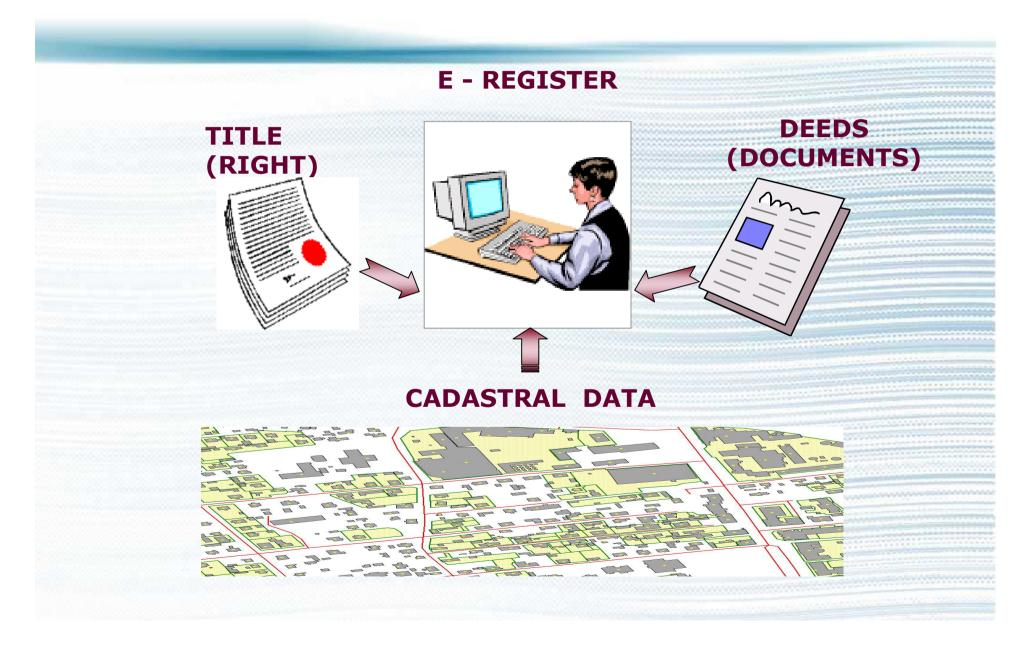
- Cadastre and legal data (graphical and descriptive) covers whole country
- Legal force has only digital data (extracts of databases)
- Data services available on-line (e-services), e-transactions in process

Multipurpose

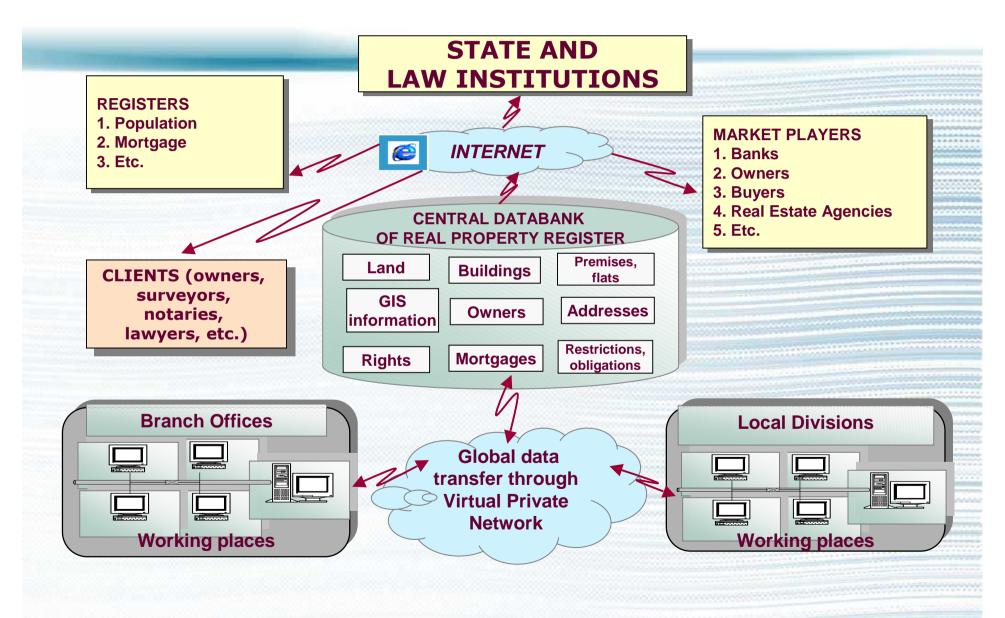
Property guaranty, taxation, valuation, market service
Self financed

- Full cost recovery from fees of the clients

LITHUANIAN REGISTRATION SYSTEM



OPERATION OF THE REAL PROPERTY DATA



THE MOST IMPORTANT QUESTION FOR THE COMPUTER BASED INFORMATION SYSTEMS





Where is a boundary ?

OUR DECISION – MAX PUBLICITY

EVERYBODY MAY MAKE A SEARCH IN THE CENTRAL DATABANK OF RPR VIA THE INTERNET ONLY THE AMOUNT OF INFORMATION DIFFERS

All actions of the Internet users are recorded in the auditing system the data thereof are used for settling according with regard to the agreements and for IP address control.

TYPES OF ORDERING INTERNET SERVICES:

- Extract from RPR by indicated property address
- Extract from RPR by indicated property owner
- Extract from RPR about real property registered within recent years
- Title document proving registration of real property object and rights thereto (a duplicate)
- Cadastral surveying of buildings
- Certificate about agricultural land plot owned by the right of ownership
- Certificate on the owners of adjacent land parcels

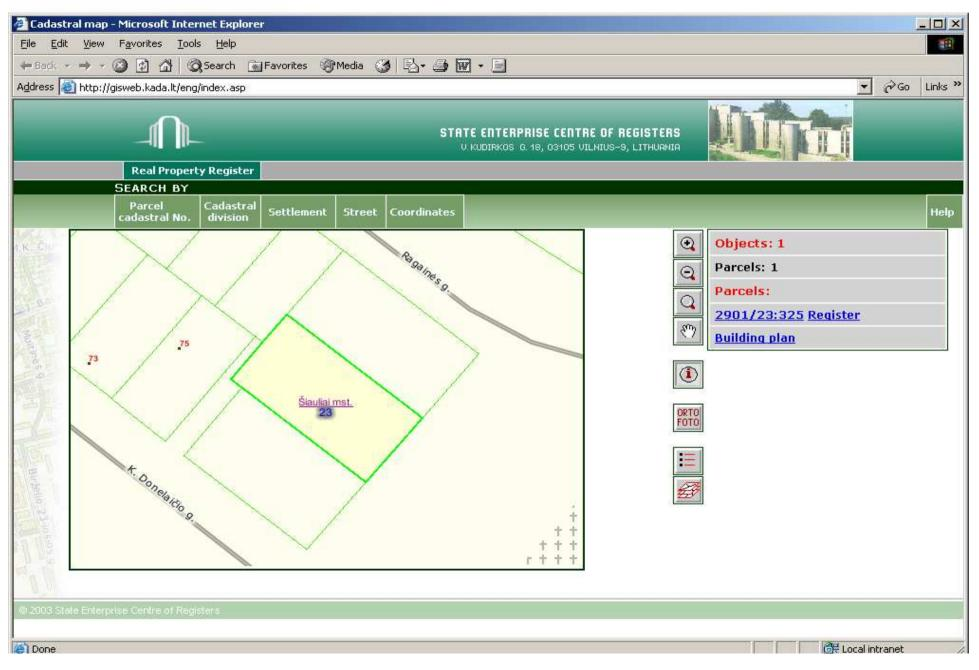
SEARCH IN REAL PROPERTY REGISTER

State Enterprise Centre of Registers - Microsoft Internet Explorer		
Eile Edit View Favorites Tools Help		
+ Back @ 🙆 🖄 🔞 Search 💿 Favorites 🛞 Media 🤅	3 8-3 7 - 5	
Address Addres		▼ 🖉 Go Links »
	STATE ENTERPRISE CENTRE OF REGISTERS V. KUDIRKOS G. 18, 03105 VILNIUS-9, LITHUANIA	
Balattingern: Roscen		
Search in Real Property Register		
Search by address		
Search by unique number		
Search by person		
Extract from Register		
© 2003 State Enterprise Centre of Registers		Back Top
		Local intranet
e .		Local intranet

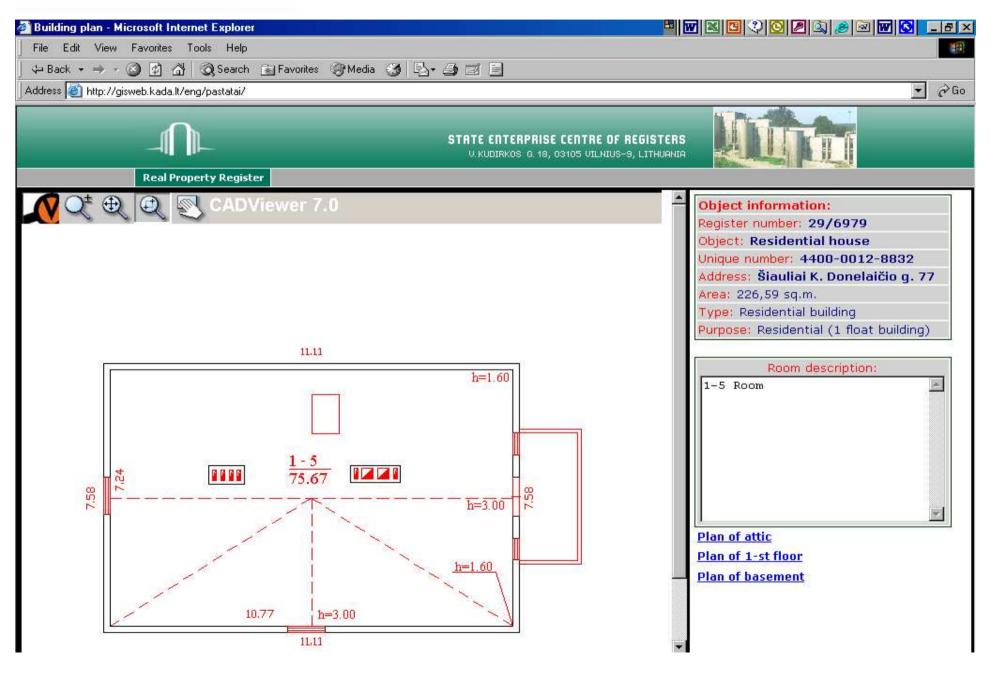
RESULTS OF SEARCHING

🎒 State Enter	rprise Centre of Registers - Microsoft Internet Explorer			×
<u>Eile E</u> dit <u>V</u>	ijew F <u>a</u> vorites <u>T</u> ools <u>H</u> elp			H
😓 Back 👻 🛋	🔸 - 🥥 😰 🚮 🕺 🧿 Search 💿 Favorites 🛞 Media 🧭 💂	5- 🗿 🗹 - 🖻		
Address 🙆 ht	tp://www.kada.lt/en/rpr/demo/i_en_res.php?tnr=&rnr=&kvt=2901&kb	ol=238snr=3258uni=8ntr=8m=8s=1	💌 🔗 Go 🛛 Link	5 »
		STATE ENTERPRISE CENTRE OF V. KUDIRKOS G. 18, 03105 VILNIUS		
	Real Property Register			
	Search by unique number This application is only for demonstration purposes. Working appli Search options: Land parcel no: "2901/23:325" with historical data	cation can be used only by registered user	s.	
1		Records 1-4 / 4		
Reg. No.	Object(-s) Unique N		Address of an object	
29/6979	Land parcel	2901-0023-0325 📓	Šiaulių m. sav. Šiaulių m. K. Donelaičio g. 77	
29/6979 29/6979	Residential building Other engineering constructions (yard facilities)	4400-0012-8832 📓 📓 4400-0012-8854	Šiaulių m. sav. Šiaulių m. K. Donelaičio g. 77 Šiaulių m. sav. Šiaulių m. K. Donelaičio g. 77	
29/6979	Other engineering constructions (yard facilities)	4400-0012-8865	Šiaulių m. sav. šiaulių m. K. Donelaičio g. 77	
	© 2003 State Enterprise Centre of Registers		Back Top	
				*

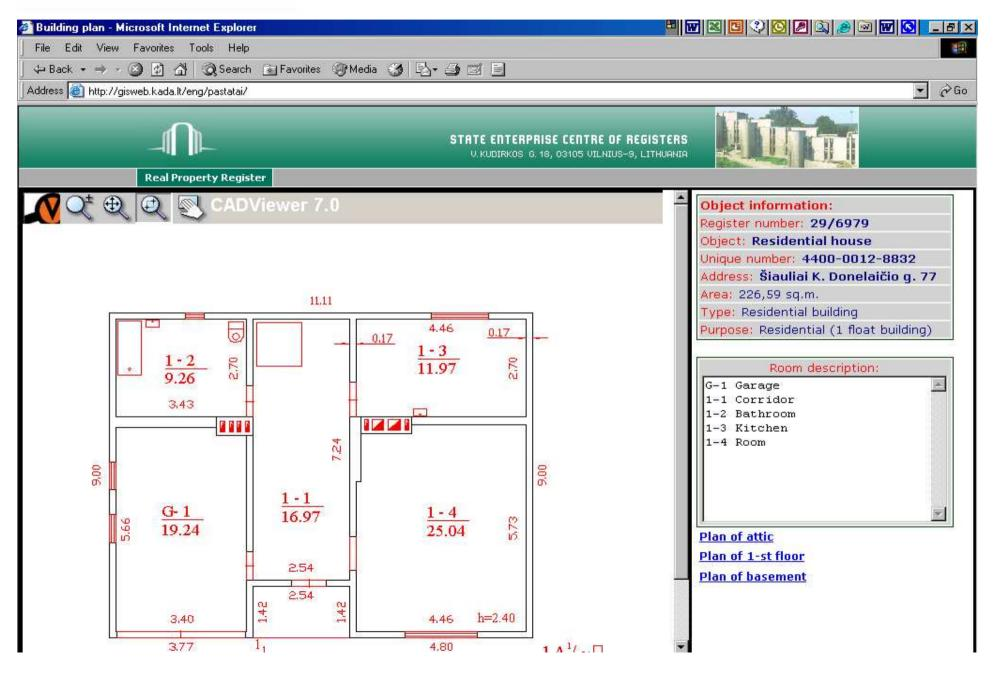
RESULTS OF SEARCHING – LAND PARCEL



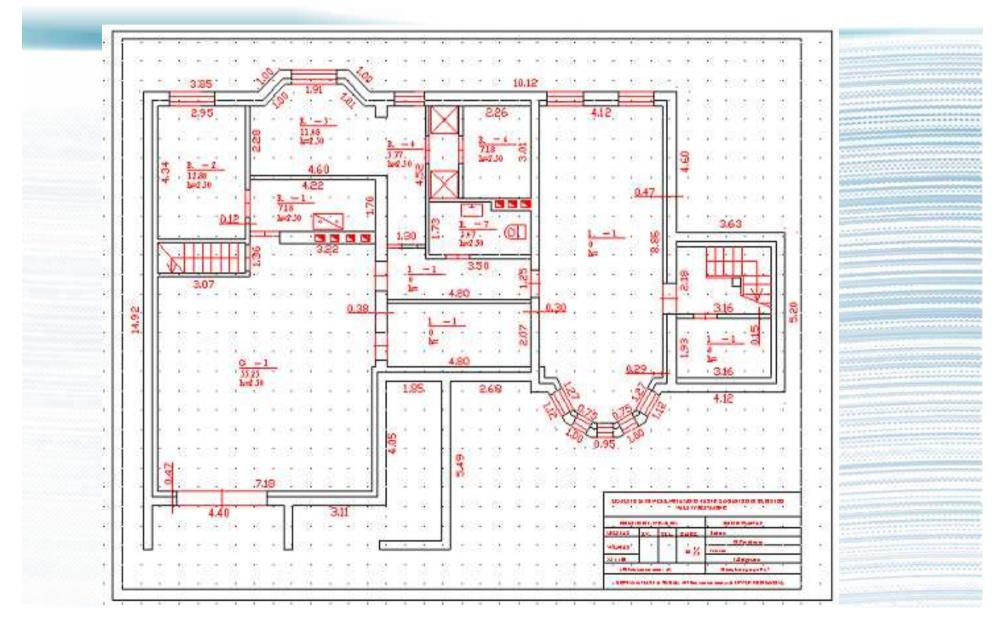
RESULTS OF SEARCHING –ATTIC PLAN




RESULTS OF SEARCHING – PLAN OF 1-ST FLOOR



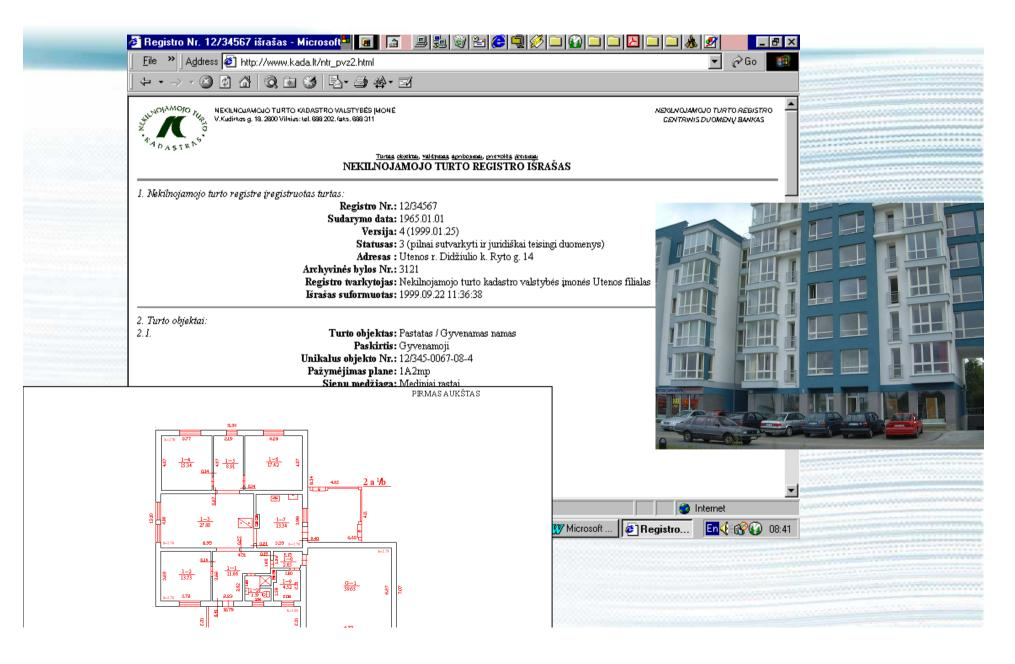
RESULTS OF SEARCHING –PLAN OF BASEMENT



RESULT OF SEARCHING - DIGITAL FOTO



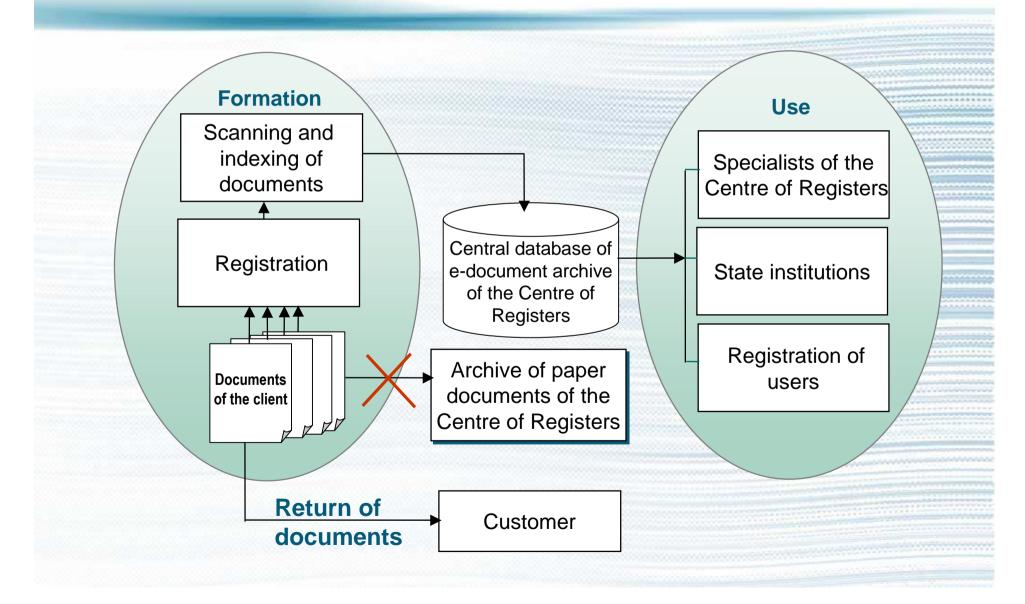
CADASTRAL AND REGISTER DATA



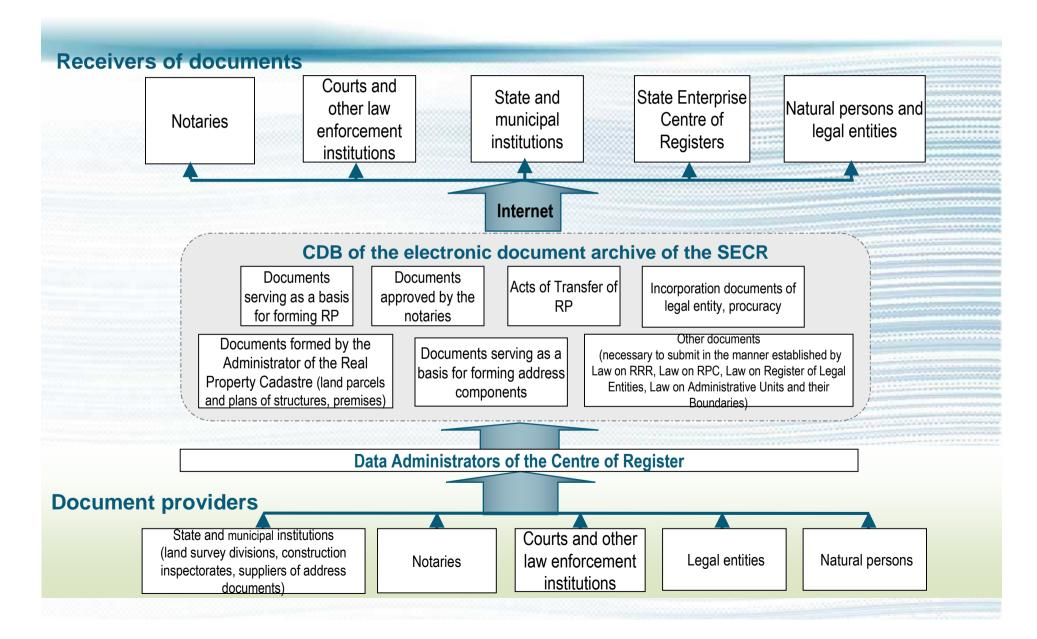
Real property cadastre and register data are collected in the central databank, which contains information about more than 5 million real properties and related rights

 Information from the central databank is available to domestic customers and international users (EULIS project)

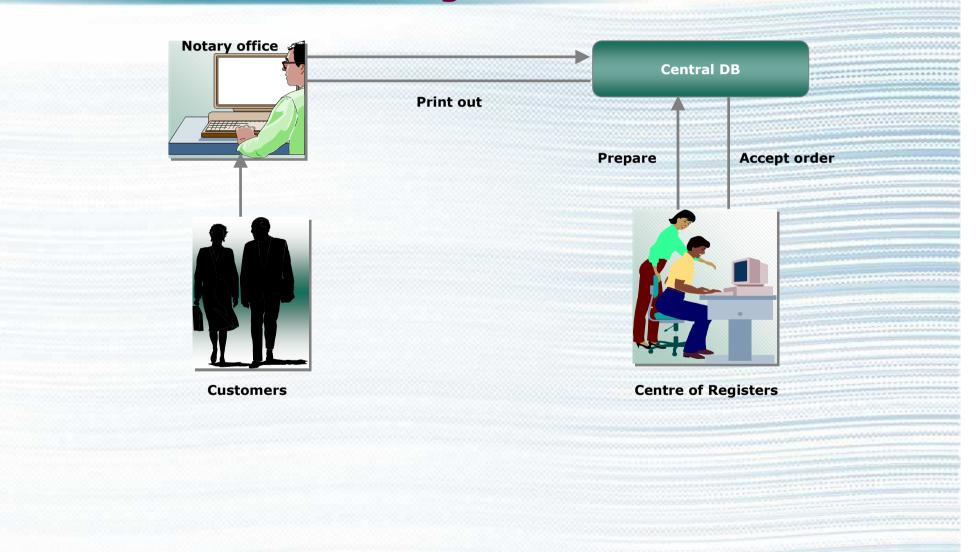
FORMATION OF DIGITAL DOCUMENTS ARCHIVE



ADMINISTRATION OF DIGITAL ARCHIVE



Services for Notaries Order of Real Property Certificates and Registration



Summary of Lithuanian Land registration system



Title registration system

Registration of rights



Deed registration system

Registration of documents



Object registration system

Registration of land parcels and real estates

Thank you for the attention...