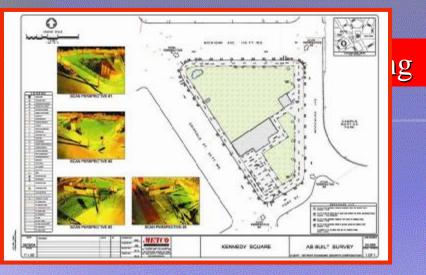
For Everyday Topogra Commissio n 7

Cadastre & Land Management Madison, Wi. 24-25, June 2005



Extracting Features from 3D Point Clouds in the Preparations of Topographic Survey Maps

By:




Bradley C. Burgess

Midwest Regional Sales Manager Leica Geosystems HDS, Inc.




Presentation Outline:

- High Definition Surveying Explained
- Executing Projects
 that Include Scannin
- Basic Methods/ Options for Extractin Geometry




• Final Delivery Example^{I-94/} Hwy. JJ, Waukesha, Wi.

Primary differentiating feature: <u>high density</u> "as-built" or "as-is"



Utilizing 3D laser technology, HDS captures, visualizes and models complex structures and sites with an unprecedented combination of completeness, speed, accuracy, and safety.






Points are recorded . . .

HDS Fundamentals:


... Over the entire surface



The data is so dense, you get the added value of an image

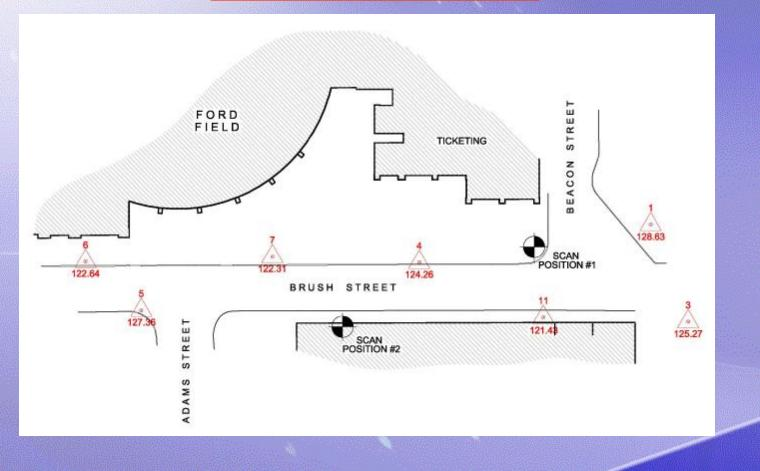
Executing Projects that Include Scanning

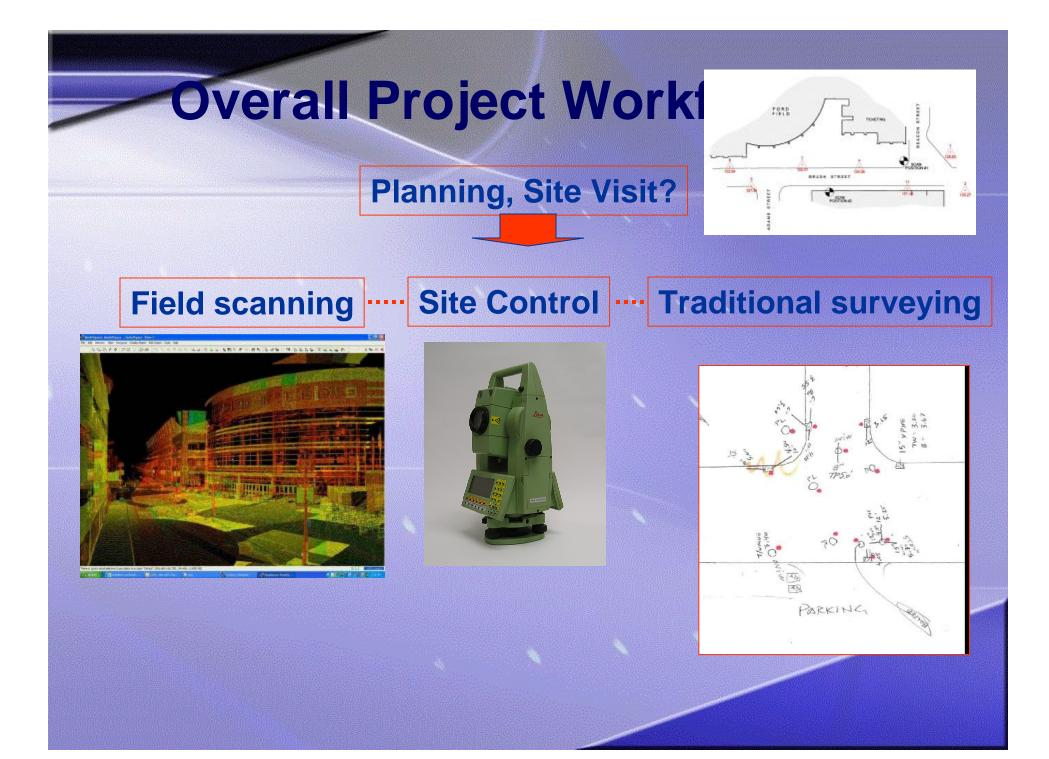
- Overall project flow
- Field workflow
- Office workflow

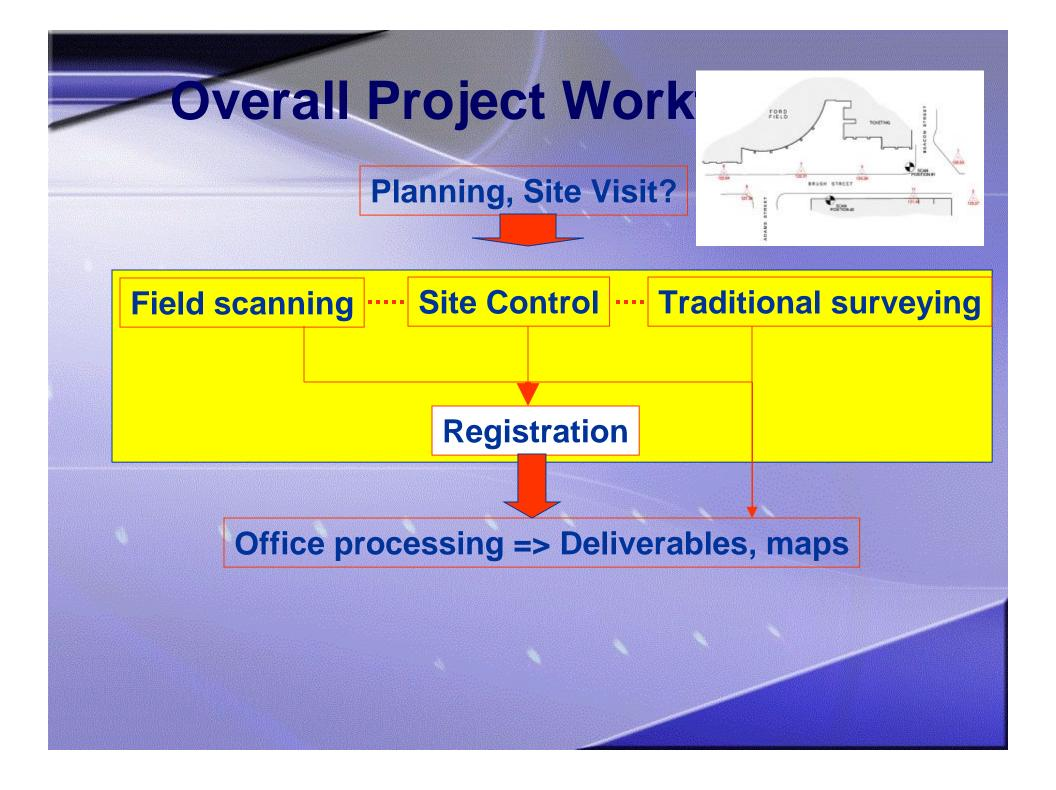


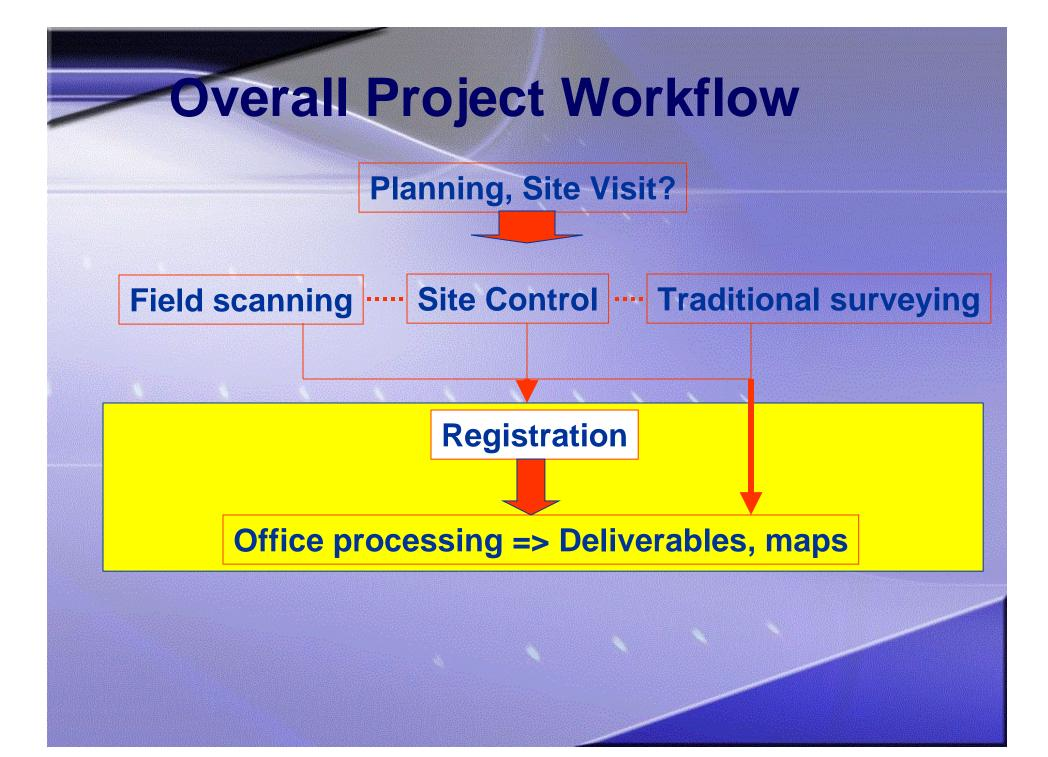
Overall Project Workflow

Planning, Site Visit?





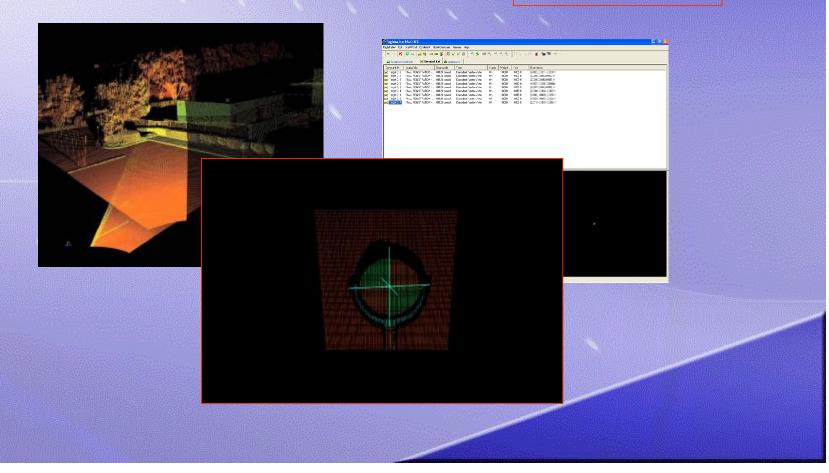




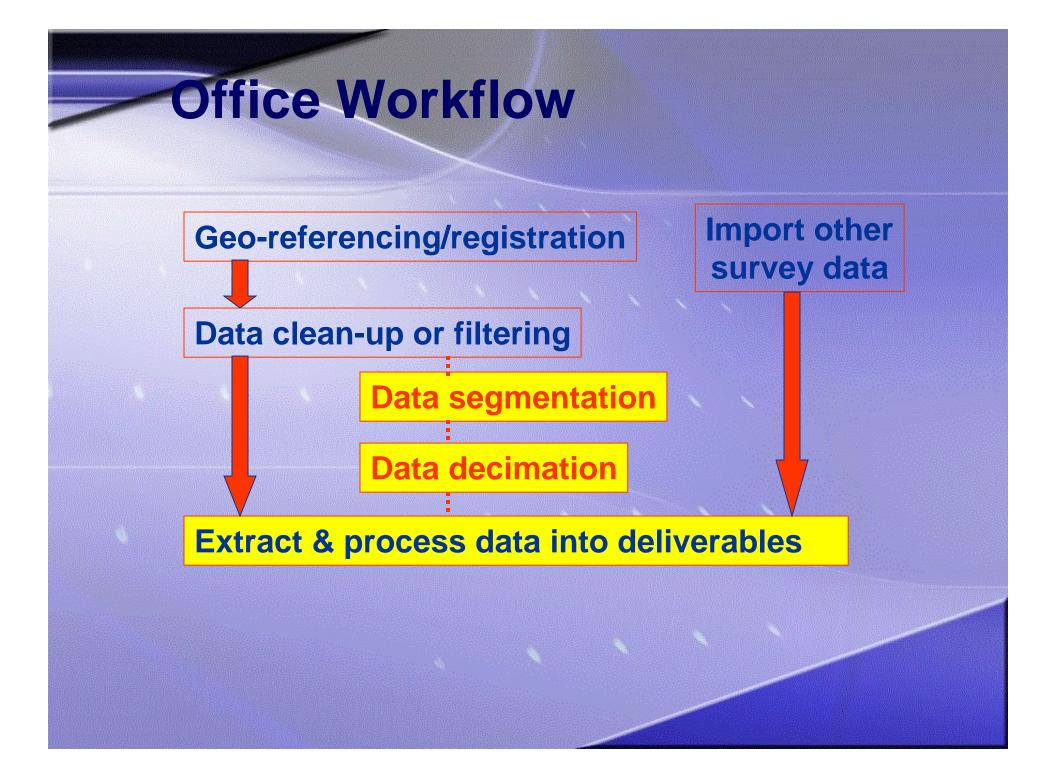
Office Workflow

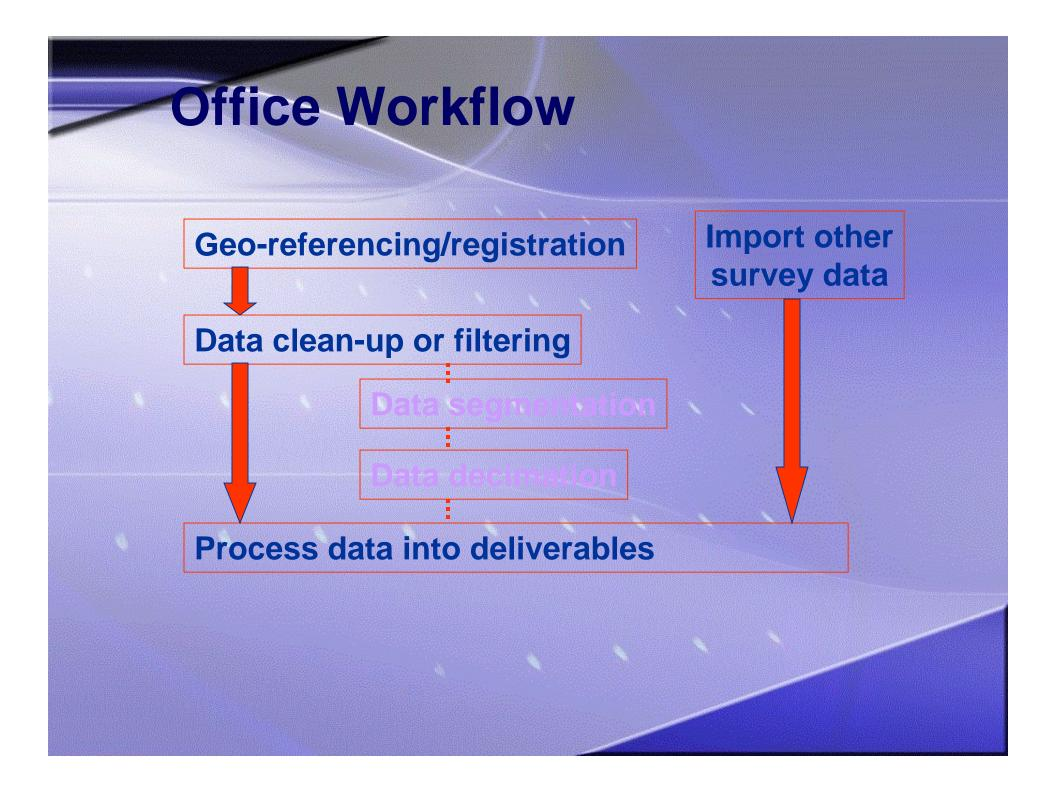
Geo-referencing/registration

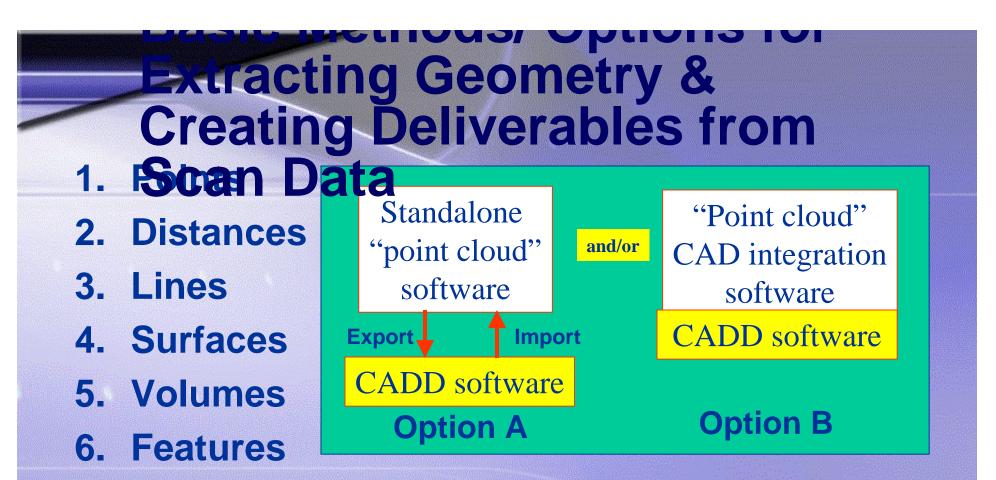
Import other survey data











- 7. Models
- 8. Using point clouds directly in design and construction QA

Extracting Points & Distances

X=3153.51

Z=121,24

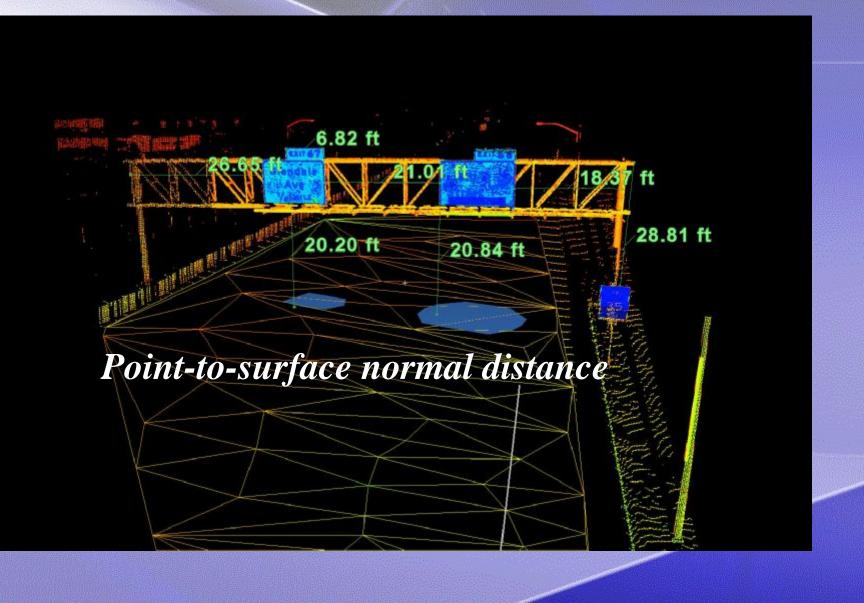
Each scan point has an X,Y,Z coordinate

Extracting Points & Distances




Point-to-point slope distance

Extracting Points & Distances




Extracting Line Work: Automatic Sections



Any interval along the alignment can be selected

Extracting Line Work: Tracing Over Points



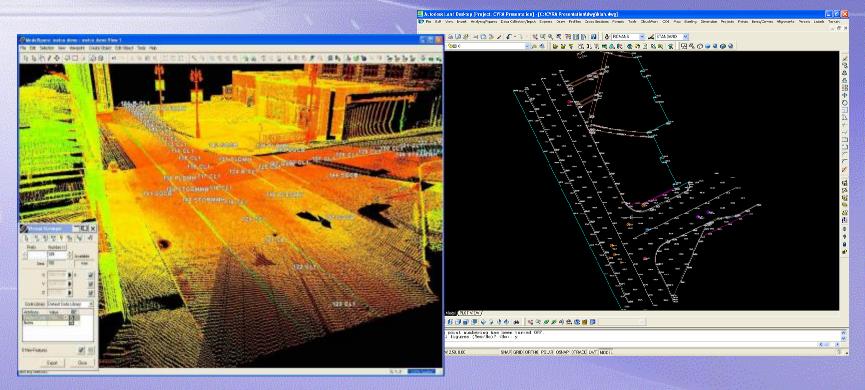






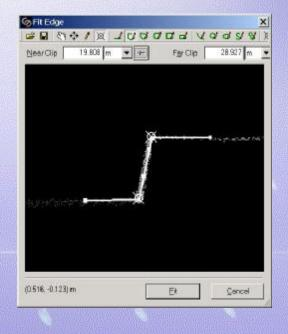
Work in 2D or 3D

Extracting Line Work: from ASCII Coded Points




This technique is also known as "Virtual Surveying"

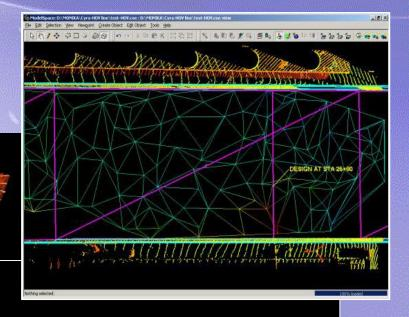
Extracting Line Work: Bestfitting of Curb Lines

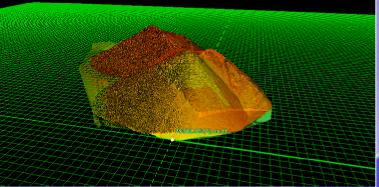




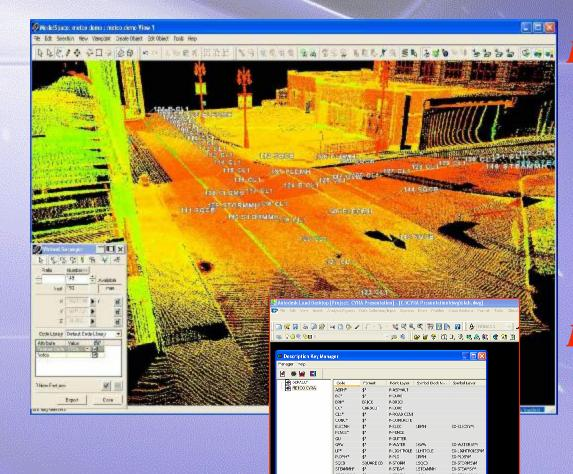
Extracting Surfaces & Volumes







Extracting Features & Symbols



STEWIN STORMON


NSTORM 1.9MH NUTL POLE (U.POLE)

S>570945# FO- IROLPSON **Description keys allow** points to be imported to designated layers with symbols attached according to point descriptions.

Data is imported to AutoCAD as Fieldbook file (.fbk)

Creating Models



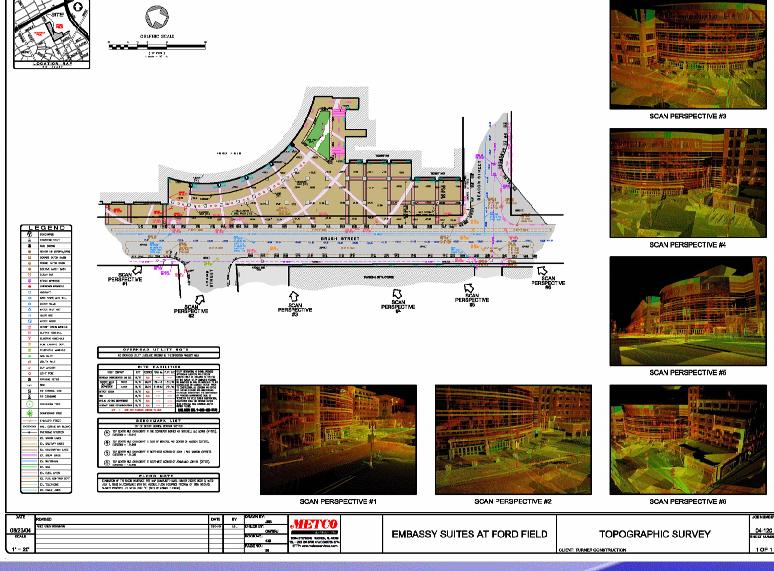












KENDARF

105

HDS: The Potential is in the



Mining the Cloud... Captur ing Relative "Delivering the Deliverables"