

Asia Pacific Capacity Development Network (AP CDN)

Report to the 42th General Assembly FIG Working Week 2019, Hanoi - Vietnam

Rob Sarib – Chair



Monday, 22 April 2019

PLATINUM SPONSORS



Trimble.

Who we are !



Different organisations who represent a diverse group of members

We work collaboratively and co-operatively to build the capabilities of geospatial and surveying professional to meet the challenges of the future

ICONS of SUCCESS

Our Purpose!

"Responsible governance frameworks and integrated administrative systems of tenure (rights and

interests) for land and marine are underninned by

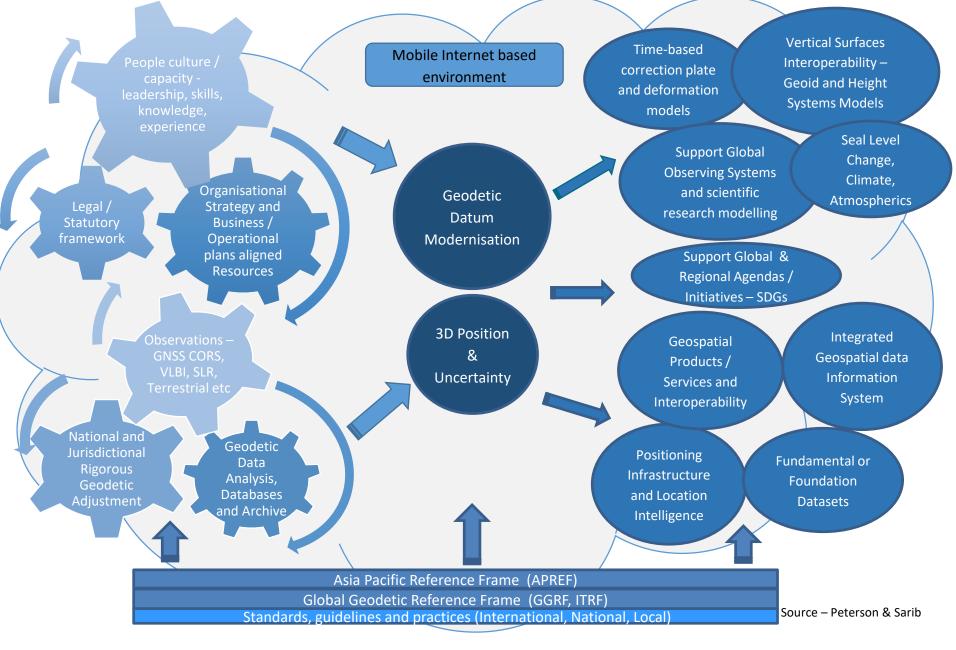




Modernisation – establish, maintain, upgrade



Modernised Geospatial Framework



Our capacity building outcomes !

- Geospatial and Surveying professionals
 - have the capability to address the regional social, economic, environmental and technological challenges
 - are self-reliant and have a culture and environment of learning, innovation, comprising of a blend of mature and young professionals, and gender.
- Activities have progressed through *alliances and relationships* with relevant like-minded bodies and / or development partners.
- Challenges are resolved by a *regional, unified, coordinated* and collaborative approach



How we achieve it !

- An *independent advocacy* role for the geospatial and surveying community
- Provision of technical, administrative and professional support and information
- Organise, facilitate and actively participative in -
 - Discussion forums
 - Meetings
 - Seminars / Workshops
 - Technical Sessions
- Encourage *co-operation and collaboration*
- Connecting and engaging professional networks



PGSC and UN GGIM Meeting – Nuku'alofa, Tonga April 2018



Launched the 10 year Strategic Plan to *"Position the Pacific Island Countries and Territories for the Future"*; the UN GGIM International Workshop on Legal & Policy Framework for Geospatial Information



Forum at the FIG Congress - Istanbul, Turkey May 2018



Positioning for the future – collaboratively formulated a **capacity building strategy, framework and implementation plans** for Asia and the Pacific, focusing on the needs / priorities ; **Identifying core competencies** for geospatial / geodetic surveying ; Investigate **who can provide the required professional development** ; Examine **mutual recognition of survey qualifications** ; Sharing resources

Reference Frame in Practice "Operational Aspects of GNSS CORS" - Suva, Fiji September 2018



Presentations and discussions - technical matters relating to GNSS CORS infrastructure ; **"What, Why and How" to build a sustainable and modernised geodetic reference frame and datum**; challenges in relation to geospatial information management and data sharing; **legal, policy**, and **codes of practice** (including standards); and the issues pertaining to **developing the capacity of surveyors** in the discipline of geodetic surveying.

UN GGIM AP Plenary / UN SCoG Meetings at the UN World Geospatial Information Congress - Deqing, China Nov 2018



Meetings / presentations on the status of the FIG AP CDN ; Work plan and joint activities for 2019 with the UN Sub Committee on Geodesy - Education Training Capacity Building WG - Allison Craddock / Mikael Lilje and UNNGGIM AP Reference Frames WG – Basara Miyahara

President of UN GGIM AP for 2018-2021 is Andy Barnicoat from Australia (Geoscience Australia). Next UN GGIM AP Plenary meeting will be held in **Canberra 4-5 November 2019.**

What is happening in Hanoi?

• Asia & the Pacific Capacity Development Network Breakfast Meeting

Wednesday, 24 April at 07:45–08:45

309b ("ESRI ROOM"), Vietnam National Convention Center Purpose of this meeting is to verify the work plan; discover and share information on FIG AP CDN activities that are occurring in Asia and the Pacific region.

• Good Practices in Land Administration in the Asia Pacific Region Wednesday, 24 April at 11:00–12:30 249bc ("SOUTH ROOM"), Vietnam National Convention Center

Jointly hosted by FIG, UN-Habitat/GLTN, LX Korea, CLSPI, FIG Asia Pacific Capacity Development Network, Vietnam Association of Geodesy, Cartography and Remote Sensing, UN-GGIM



What is happening in Hanoi?

 Strengthening Partnerships in Land Governance in the Asia Pacific Region

Wednesday, 24 April 14:00–15:30

249bc ("SOUTH ROOM"), Vietnam National Convention Center Jointly hosted by FIG, UN-Habitat/GLTN, LX Korea, CLSPI, FIG Asia Pacific Capacity Development Network, Vietnam Association of Geodesy, Cartography and Remote Sensing, UN-GGIM

 Developing Capacity for Geodetic Infrastructure and Systems I and II (TS06I and TS07I) Thursday, 25 April at 11:00–12:30 and 14:00–15:30 249bc ("SOUTH ROOM"), Vietnam National Convention Center



What is happening in Hanoi?

Developing Capacity for Geodetic Infrastructure and Systems I and II

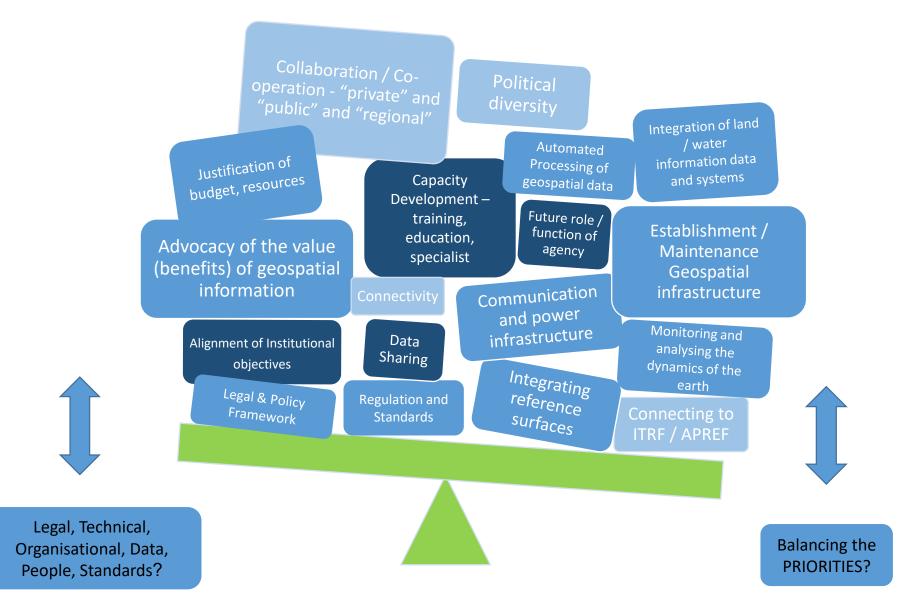
Jointly hosted with UN Global Geospatial Information Management for Asia Pacific Working Group 1 (UN-GGIM-AP WG1), UN Sub Committee on Geodesy Education Training and Capacity Building (UN SCoG ETCB)

Chair: Ms. Allison Craddock, United States and Mr. Basara Miyahara, Japan

- Country reports from the Asia Pacific region on the status of geodetic infrastructure / systems; major challenges; capacity development initiatives.
- Reports from the UN GGIM AP WG1, UN SCoG ETCB and FIG AP CDN on their workings and activities re building geodetic capacity
- A practical perspective on the principles and implementation of the UN Integrated Geospatial Information Framework.
- Case Studies on collaboration, strategic / operational planning, and political will re geodetic infrastructure and capability development

Opportunity to have open discussions on the development of a roadmap for the way forward

Which challenges are the priorities ?



What are the capabilities to enable geospatial organisations to

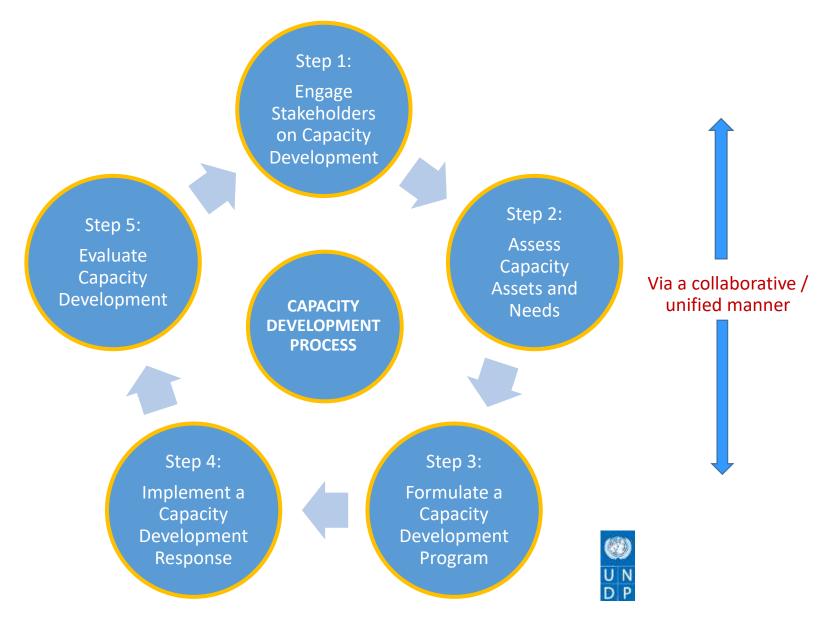
- Establish and maintain *Geospatial Reference Systems*
- Use *intelligent geospatial data* (maps etc.) as a highly effective and advanced tool for *decision making*.
- Ensure *data is digital , interactive and has effective visualization*
- Incorporating geospatial information and technology in workflow management
- Form geospatial information technology *business strategies, plans* and programs that are part of a national agenda

What are the capabilities to enable geospatial organisations to

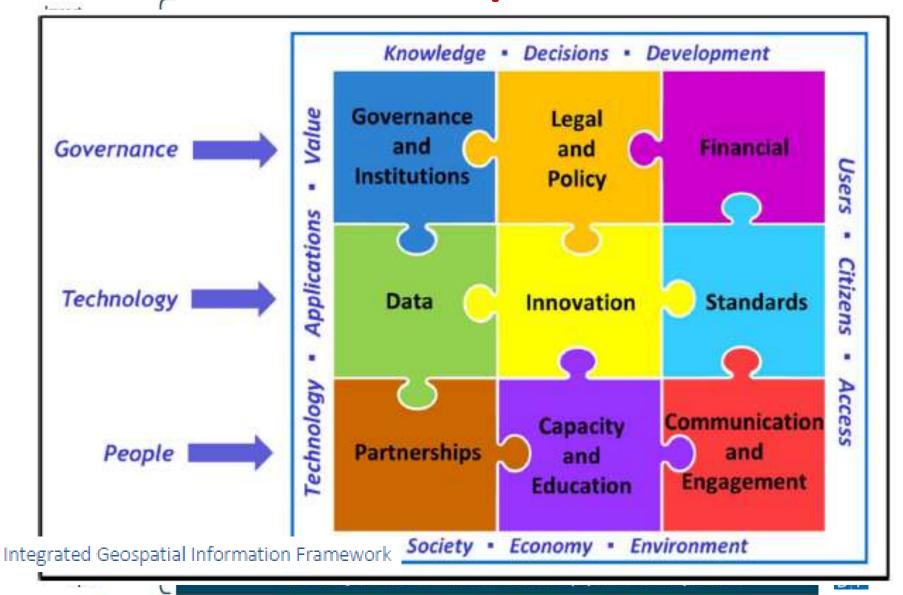
- Provide *geospatial solutions for non-traditional sectors* such as real-estate, building engineering, architecture, banking and financial services, retail and logistics, forestry etc.
- **Collaborate with a diverse group** of industry bodies, professional member networks, and commercial institution in delivery of services, products / applications (hardware, software, and content)

And how are we going to build the required capabilities ?

Capacity Development Process



Capacity Development Strategy, Framework , Implementation



Have a productive and enjoyable -Working Work !



Collaboration is the KEY ! Our geospatial future is in our hands



