



FIG President schedule 2009

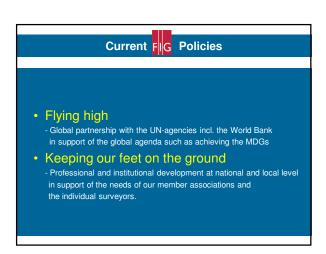
30 January-1 February, DdL Annual meeting, Nyborg, Denmark


10-13 February, Map World Forum, Hyderabad, India
13-14 February, Survey of India, Delni, India
13-14 February, Department of Surveying and Mapping, Kathmandu, Nepal
26-28 February, Fig Commission 2 workshop, Vienna, Austria


9-11 March, Joint FIGWB Conference, Washington DC, USA
30 March- 3 April, UN-HABITAT Governing Council meeting, Nairobi, Kenya
18-22 April GeoSiberia, Novosibirsk, Russia
3-8 May, FIG Working Week, Eilat, Israel
23-28 May, UN-PCAP Conference, Tehran, Iran

15-19 June, GSDI-11, Rotterdam. The Netherlands
29 June- 1 July, Conference of the Arab Union of Surveyors, Beirut, Lebanon
5-7 August, Nordic Congress of Surveyors, Aalborg, Denmark
10-14 August, UN RCC-A, New York

24-25 September, Annual meeting of the Norwegian Surveyors, Oslo, Norway
8 October, FIG Com 7 Annual meeting, Kuala Lumpur, Malaysia
17-22 October, FIG regional Conference, Hanol, Vietnam
26-27 October, IN RCC-AP, Bangkok, Thalistiute of Surveyors, Abuja, Nigeria
4-5 November IIII-Habitat CIT Partner's Meeting, Nairobi, Kenya







The Role of FIG

- Professional Development
 - Global forum for professional discussions and interactions through conferences, symposia, commission working groups, .
- Institutional Development
 - Capacity building through Institutional support for educational and professional and institutional development at national level
- Global Development
 - Cooperation with the UN agencies, FAO, UN.Habitat and World Bank, and sister organisations through Joint Board of Geospatial Information Societies.
- Information and Communication
 - website, annual review, publications
 - FIG Office
 - administration, finances

Professional Development

Annual working weeks

Hong Kong 2007 Stockholm 2008 Eilat 2009 Marrakech 2011

Biennial regional Conferences

Costa Rica 2007 Hanoi 2009

FIG Congress every four years Sydney 2010

Commission work plans

10 technical commissions Interaction with national delegates

Commission working groups

Commission workshops and seminars

Especially Com 2, 3, 6, 7 and 9 has been very active in this regard





Commission Work Plans - the heart and engine of FIG



Commission 1, Professional Practice

ssion 3, Spatial Information Management



Institutional Development

Member support
FIG provide institutional support to help
members to help building educational programs
and their institutional basis
And to help national agencies to build systems
in surveying, mapping and land management

Latin America (regional institution) Africa Task Force Francophone countries Arab countries (Arab Union of Surveyors) Asia (Nepal, India, Central Asia)

Task ForcesGuidelines on Institutional and Organisational Development

Previously: Mutual recognition; Code of Ethics New: Spatial Enabled Society; Africa Task Force

Networks

Standards Young Surveyors





Global Development

FAO, projects on capacity building, good governance, land economics.

UN-HABITAT, partner in the GLTN network, projects on informal settlement, informal development, gendered land

World Bank, joint activities; publications, and joint conference March 2009 on Land Governance in support of the MDGs

Global partnership is the link that drives development for achieving the global agenda such as the MDGs







Global recognition national recognition



local recognition

Global Partnership on Land Governance



Is strongly committed to the MDGs and the UN-Habitat agenda on the GLTN

> No development will take place without having a spatial dimension No development will happen without the footprint of the surveyor

Land Governance in support of the Millennium Development Goals

Goal 1: Eradicate extreme poverty and hunger

Goal 2: Achieve universal primary education

Goal 3: Promote gender equality and empower women

Goal 4: Reduce child mortality

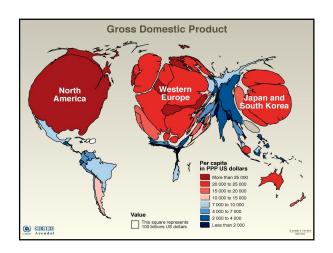
Goal 5: Improve maternal health

Goal 6: Combat HIV/AIDS, malaria and other diseases

Goal 7: Ensure environmental sustainability

Goal 8: Develop a Global Partnership for Development

The framework includes 18 targets and 48 indicators enabling the ongoing monitoring of annual progress



The role of surveyors is changing

From measurement

Surveyors will still be high level experts within measurement science, but due to technology development the role is changing more into managing the measurements

To management

Surveyors will increasingly contribute to building sustainable societies as experts in managing land and properties

The land professionals

Land governance

Land governance is about the policies, processes and institutions by which land, property and natural resources are managed.

This includes decisions on access to land; land rights; land use; and land development.

Land governance is about determining and implementing sustainable land policies.

Land Governance - The Big Challenges

Contributing to achieving the MDGs - towards development, security and human rights for all.

This also include the big challenges of the new millennium:

- · Climate Change
- Food Shortage
- · Energy Scarcity
- Urban Growth
- Environmental degradation
- Natural Disasters

All these issues relate to governance and management of land

