The Role of FIG


In contribution to professional development and the global agenda

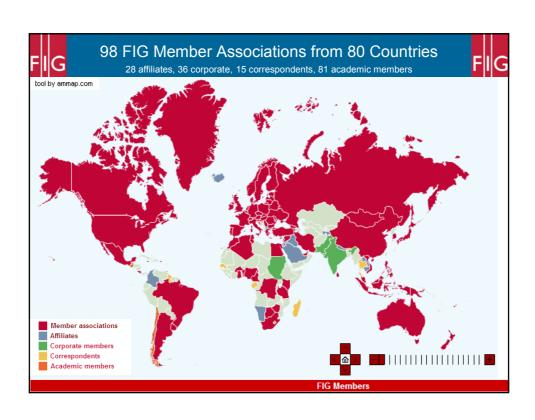
Prof. Stig Enemark

FIG President
Aalborg University, Denmark

ONIGT - RABAT, MOROCCO 17 - 20 OCTOBER 2008









Current FIG Policies

- Flying high
 - Global partnership with the UN-agencies incl. the World Bank in support of the global agenda such as achieving the MDGs
- · Keeping our feet on the ground
 - Professional and institutional development at national and local level in support of the needs of our member associations and the individual surveyors.



What is the role of the Surveyors? Is it changing?

FIG Policies - the big swing

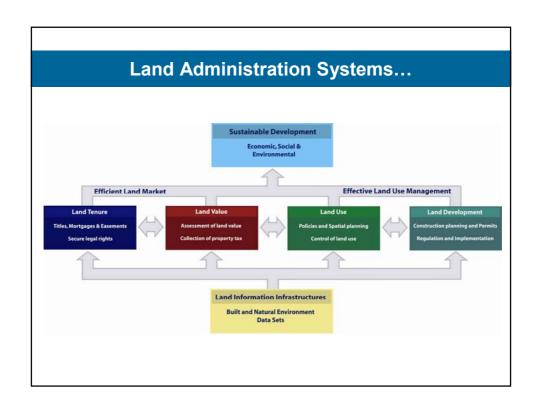
From Measurement

Surveyors will still be high level experts within measurement science, but due to technology development the role is changing into managing the measurements

To Management

Surveyors will increasingly contribute to building sustainable societies as experts in managing land and properties

The Land Professionals



Land Governance - The Big Challenges

Contributing to achieving the MDGs - towards development, security and human rights for all.

This also include the big challenges of the new millennium:

- Climate Change
- Food Shortage
- Energy Scarcity
- Urban Growth
- Environmental degradation
- Natural Disasters

All these issues relate to governance and management of land

The role of the surveying profession

Land governance and management is a core area for surveyors – the Land Professionals. It will require:

- · High level geodesy models to predict future change
- Modern surveying and mapping tools to support management and implementation
- Spatial data infrastructures to support decision making on the natural and built environment
- Secure tenure systems
- Sustainable systems for land valuation, land use management and land development
- Systems for transparency and good governance

Land governance is a cross cutting issue confronting all traditional silo-organised land administration systems.



Do Surveyors have a role to play in the global agenda?

No development will take place without having a spatial dimension

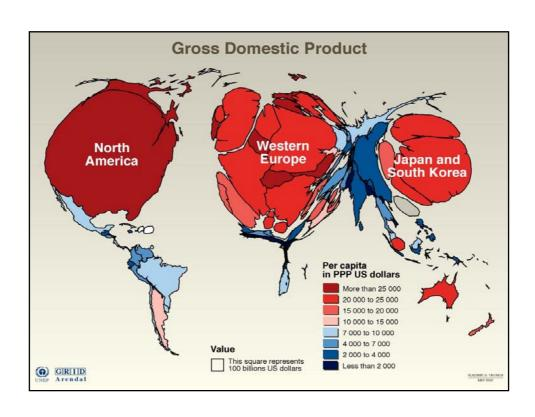
No development will happen without the footprint of the surveyor

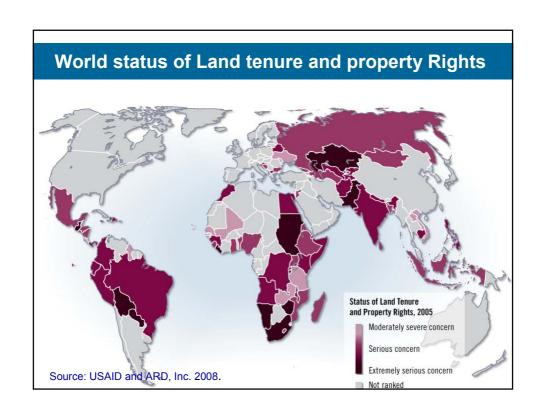
The UN Millennium Development Goals


- Goal 1: Eradicate extreme poverty and hunger
- Goal 2: Achieve universal primary education
- Goal 3: Promote gender equality and empower women
- Goal 4: Reduce child mortality
- Goal 5: Improve maternal health
- Goal 6: Combat HIV/AIDS, malaria and other diseases
- Goal 7: Ensure environmental sustainability

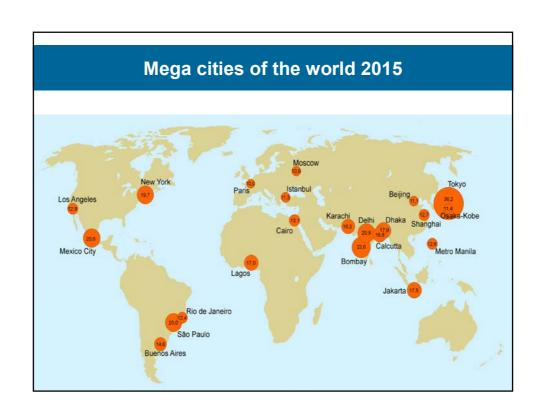
Goal 8: Develop a Global Partnership for Development

The framework includes 18 targets and 48 indicators enabling the ongoing monitoring of annual progress







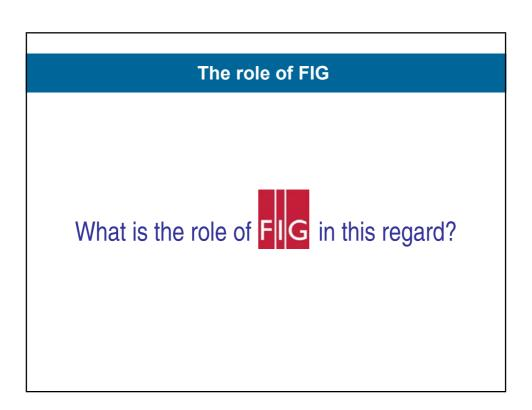



















The Role of FIG

- · Professional Development
 - Global forum for professional discussions and interactions
 - Conferences, symposia, commission working groups,
- · Institutional Development
 - Institutional support for educational and professional development at national and international level
 - Building the capacity
- · Global Development
 - Cooperation with international NGO's such as the UN agencies, World Bank, and sister organisations
 - Joint activities and common policy-making to reduce poverty and enforce sustainable development

Professional Development

FIG Commissions

Work plans, working groups,

involvement of national delegates professional development at national and individual level.

FIG Conferences

Annual Working Weeks, biannual regional conferences

- involvement of national delegates and international cooperation
- professional development at national and individual level.

Commission seminars and workshops

International cooperation – new knowledge – professional development



Institutional Development

Capacity building

Institutional support at national level for development of education and training, surveying and land administrations systems, surveying associations.

Task forces

Mutual Recognition of Professional Qualifications - Guidelines Institutional and Organisational Development - Guidelines

Networks

Standards – liaison with standardisation bodies Young Surveyors – integration generation



The Role of the Surveying Associations

- Professional Skills
 - High level education and training
 - CPD opportunities and requirements.
- Professional Responsibilities
 - Toward the clients
 - Toward society
 - Strong professional organisations
- Professional and Ethical Codes of Conduct
 - Providing common values of honesty, integrity, responsibility
 - Standards for delivery of professional services
 - Indemnity insurance

Global Development

- UN agencies have access to national governments and to setting an global agenda – but will often depend on interest groups and NGO's for implementing this agenda.
- as an international NGO has access to national associations and individual professionals but will often depend on the UN-agencies to determine the agenda
- Global partnership will then establish the link that drives development for achieving the global agenda such as the Millennium Development Goals.
- Global recognition → national recognition → local recognition

FIG Global Partnership with

- FAO, projects on capacity building,
 good governance, land economics, etc....
- UN-HABITAT, partner in the GLTN network, projects on informal settlement, informal development, gendered land tools, etc....
- World Bank, joint activities and publications, and joint conference March 2009 on Land Governance in support of the MDGs







Partnership with UN-Habitat

Informal settlements

Traditional cadastral systems do not provide for security of tenure in informal settlements.

A more flexible system is needed for identifying the various kind of social tenure existing in informal settlements.

Such systems must be based on a global standard and must be manageable by the local community itself:

cooperates with UN-Habitat to develop

The Social Tenure Domain Model.

